

ROCKWALL CITY COUNCIL MEETING

Tuesday, February 18, 2025 - 5:00 PM

City Hall Council Chambers - 385 S. Goliad St., Rockwall, TX 75087

I. Call Public Meeting to Order

II. Executive Session

The City of Rockwall City Council will recess into executive session to discuss the following matter as authorized by chapter 551 of the Texas government code:

- 1. Discussion regarding nomination for filling vacant seat on the Rockwall Central Appraisal District (CAD) Board of Directors, pursuant to Section 551.074 (personnel matters).
- 2. Discussion regarding (re)appointments to city regulatory boards and commissions, pursuant to §551.074 (Personnel Matters).
- **3.** Discussion regarding possible legal action for unpaid taxes against Rockwall RMKP, LP (Hampton Inn), pursuant to §551.071 (Consultation with Attorney).
- III. Adjourn Executive Session
- IV. Reconvene Public Meeting (6:00 P.M.)
- V. Invocation and Pledge of Allegiance Mayor Pro Tem Jorif
- VI. Proclamations / Awards / Recognitions
 - 1. Teen Dating Violence Awareness Month Proclamation

VII. Appointment Items

1. Appointment with Planning & Zoning Commission representative to discuss and answer any questions regarding planning-related cases on the agenda.

VIII. Open Forum

This is a time for anyone to address the Council and public on any topic not already listed on the agenda or set for a public hearing. To speak during this time, please turn in a (yellow) "Request to Address City Council" form to the City Secretary either before the meeting or as you approach the podium. Per Council policy, public comments should be limited to three (3) minutes out of respect for others' time. On topics raised during Open Forum, please know Council is not permitted to respond to your comments during the meeting since the topic has not been specifically listed on the agenda (the Texas Open Meetings Act requires that topics of discussion/deliberation be posted on an agenda not less than 72 hours in advance of the Council meeting). This, in part, is so that other citizens who may have the same concern may also be involved in the discussion.

IX. Take Any Action as a Result of Executive Session

X. Consent Agenda

These agenda items are routine/administrative in nature, have previously been discussed at a prior City Council meeting, and/or they do not warrant Council deliberation. If you would like to discuss one of these items, please do so during "Open Forum."

- **1.** Consider approval of the minutes from the February 3, 2025, city council meeting, and take any action necessary.
- P2025-001 Consider a request by the City of Rockwall for the approval of an ordinance abandoning public right-of-way and a <u>Replat</u> for Lot 12, Block A, The Meadows Addition being a 0.306-acre tract of land identified as the Greenbelt & Utility Easement, Block A, Meadows Addition, City of Rockwall, Rockwall County, Texas, zoned Planned Development District 17 (PD-17), and generally located at the terminus of Hail Drive and take any action necessary (2nd Reading).
- 3. P2025-002 Consider a request by the City of Rockwall for the approval of an ordinance abandoning public right-of-way and a <u>Final Plat</u> for Lots 1-4, Block A, Fox-Harris Addition being a 1.124-acre tract of land identified as Lots 1 & 2, Block A, Fox Addition; Lot 3 of the Richard Harris No. 3 Addition; and Lot B, Block 48A, B. F. Boydston Addition, City of Rockwall, Rockwall County, Texas, zoned Single-Family 7 (SF-7) District, addressed as 205 & 209 S. Clark Street and 206 & 210 Wade Drive, and take any action necessary (2nd Reading)
- 4. Consider awarding bid to Lake Country Chevrolet for the purchase of 2 vehicles for a total amount of \$134,970.50 to be funded by Streets Operating Budget, as well as authorizing the City Manager to execute the associated purchase order, and take any action necessary.
- 5. Consider approval of the construction contract for SH 276 Utility Relocation Project and authorize the City Manager to execute a construction contract with J&L Construction, in the amount of \$2,879,771.00, to be funded by the 2024 Water and Sewer Bonds, and take any action necessary.
- **6.** Consider approval of Hotel Occupancy Tax (HOT) Subcommittee recommendation for funding Oasis Pickleball in the amount of \$60,000 and Boys & Girls Club Duck Regatta in the amount of \$60,000 from Hotel Occupancy Taxes and authorize the City Manager to execute the agreements, and take any action necessary.

XI. Public Hearing Items

If you would like to speak regarding an item listed below, please turn in a (yellow) "Request to Address City Council" form to the City Secretary either before the meeting or as you approach the podium. The Mayor or Mayor Pro Tem will call upon you to come forth at the proper time. Please limit your comments to no more than three minutes.

 Z2025-002 - Hold a public hearing to discuss and consider a request by Lee Wickland of Wickland's Sweet Connection on behalf of Windy Busher of Revive for the approval of an ordinance for a <u>Specific Use Permit (SUP)</u> allowing a General Retail Store and Limited Service Restaurant on a 0.1617-acre parcel of land identified as Lot 1, Block 1, Henry Addition, City of Rockwall, Rockwall County, Texas, zoned Planned Development District 50 (PD-50) for Residential Office (RO) District land uses, situated within the North Goliad Corridor Overlay (NGC OV) District, addressed as 907 N. Goliad Street, and take any action necessary (1st Reading). 2. Z2025-003 - Hold a public hearing to discuss and consider a request by Trenton Austin of GT Plumbing Services, LLC on behalf Tim Connolly of Connolly Squared, LLC for the approval of an ordinance for a <u>Zoning Change</u> to amend Planned Development District 46 (PD-46) [Ordinance No. 21-32] being a 47.37-acre tract of land situated within the J. A. Ramsey Survey, Abstract No. 186, City of Rockwall, Rockwall County, Texas, zoned Planned Development District 46 (PD-46) for Commercial (C) District land uses, situated within the SH-276 Overlay (SH-276 OV) District, generally located at the northeast corner of Corporate Crossing and SH-276, and take any action necessary (1st Reading).

XII. Adjournment

This facility is wheelchair accessible and accessible parking spaces are available. Request for accommodations or interpretive services must be made 48 hours prior to this meeting. Please contact the City Secretary's Office at (972) 771-7700 or FAX (972) 771-7727 for further information.

The City of Rockwall City Council reserves the right to adjourn into executive session at any time to discuss any of the matters listed on the agenda above, as authorized by Texas Government Code ¶ 551.071 (Consultation with Attorney) ¶ 551.072 (Deliberations about Real Property) ¶ 551.074 (Personnel Matters) and ¶ 551.087 (Economic Development)

I, Kristy Teague, City Secretary for the City of Rockwall, Texas, do hereby certify that this Agenda was posted at City Hall, in a place readily accessible to the general public at all times, on the 14th day of February 2025 at 5 PM and remained so posted for at least 72 continuous hours preceding the scheduled time of said meeting.

Kristy Teague, City Secretary or Margaret Delaney, Asst. to the City Sect. Date Removed



Whereas, teen dating violence is defined as "physical, sexual, psychological, or emotional abuse within a dating relationship among adolescents;" and

Outereas, teen dating violence may occur in person, on social media, online, or through other electronic communication and may be verbal or physical abuse, cyberstalking, non-consensual distribution of intimate images, or other technology-facilitated acts; and

Whereas, according to the National Coalition Against Teen Dating Violence:

- nearly 21% of female and 13.4% of high school students report being physically or sexually abused by a dating partner;
- each year, nearly 1.5 million high school students in the U.S. are physically abused by dating partners;
- 57% of teens know someone who has been physically, sexually, or verbally abusive in a dating relationship, and only 33% of teenage dating abuse victims ever told anyone about it.
- College campuses have even more concerning statistics, with 43% of college women reporting violent or abusive behaviors from their partner and one in five women being sexually assaulted during their college tenure.

Whereas, educating teens about healthy relationships, domestic violence, sexual assault, dating violence, cyber bullying, and stalking, as well as demonstrating to them proper behaviors within dating relationships are all ways to help mitigate teen dating violence in our society; and

Whereas, teens also understanding the real consequences associated with actions that are classified as violence can help lessen violence, within both teen dating relationships and within future marriages.

Now, Therefore, I, Trace Johannesen, Mayor of the City of Rockwall, Texas, do hereby proclaim the month of February as

Teen Dating Violence Awareness Month

in the City of Rockwall and encourage all citizens to help raise awareness about teen dating violence in our community, to support organizations that aim to eradicate this crime and to assist those affected.

In Mitness Minereof, I hereunto set my hand and official seal this 18th day of February, 2025.

Trace Johannesen, Mayor



ROCKWALL CITY COUNCIL MEETING

Monday, February 3, 2025 - 5:00 PM

City Hall Council Chambers - 385 S. Goliad St., Rockwall, TX 75087

I. Call Public Meeting to Order

Mayor Johannesen called the public meeting to order at 5:00 p.m. Present were Mayor Trace Johannesen, Mayor Pro Tem Clarence Jorif and Councilmembers Sedric Thomas, Mark Moeller, Anna Campbell, Dennis Lewis and Tim McCallum. Also present were City Manager Mary Smith and Assistant City Manager Joey Boyd. City Attorney Frank Garza remotely participated in Executive Session by video teleconference (ZOOM) and was not present in person for the public meeting.

The mayor read the below-listed discussion items into the record before recessing the public meeting to go into Executive Session at 5:01 p.m.

II. Executive Session

The City of Rockwall City Council will recess into executive session to discuss the following matter as authorized by chapter 551 of the Texas government code:

- **1.** Discussion regarding (re)appointments to city regulatory boards and commissions, pursuant to §551.074 (Personnel Matters).
- **2.** Discussion regarding mandated notifications to the community, pursuant to Section §551.071 (Consultation with Attorney).
- III. Adjourn Executive Session

Council adjourned Executive Session at 5:40 p.m.

IV. Reconvene Public Meeting (6:00 P.M.)

Mayor Johannesen reconvened the public meeting at 6:00 p.m.

V. Invocation and Pledge of Allegiance - Councilmember Moeller

Councilmember Moeller delivered the invocation and led the Pledge of Allegiance.

VI. Open Forum

Mayor Johannesen explained how Open Forum is conducted, asking if anyone would like to come forth and speak at this time. There being no one indicating such, he then closed open forum.

VII. Take Any Action as a Result of Executive Session

Councilmember Lewis moved to appoint Mary Jo Marvin to fill a vacant seat on the city's ART Commission for an initial term to run through August of 2026. Councilmember Thomas seconded the motion, which passed by a vote of 7 ayes to 0 nays.

VIII. Consent Agenda

- **1.** Consider approval of the minutes from the Jan. 21, 2025 city council meeting, and take any action necessary.
- 2. Z2024-062 Consider a request by Tzemach Moshe Kalmenson for the approval of an ordinance for a <u>Zoning Change</u> amending Planned Development District 50 (PD-50) [Ordinance No. 23-60] to incorporate an additional 0.2010-acre parcel of land and amend the land uses for the purpose of allowing the *House of Worship* land use by Specific Use Permit (SUP) within the district being a 21.467-acre tract of land situated within the S. S. McCurry Survey, Abstract No. 146 and B. F. Boydston Survey, Abstract No. 14, City of Rockwall, Rockwall County, Texas, zoned Planned Development District 50 (PD-50) for Residential-Office (RO) District land uses and Single-Family 10 (SF-10) District, situated within the North Goliad Corridor Overlay (NGC OV) District, generally located along N. Goliad Street [*SH-205*] north of Olive Street and south of Live Oak Street, and take any action necessary (2nd Reading).
- **3. Z2024-064** Consider a request by Inocencio Barron on behalf of Ariel Palacios for the approval of an ordinance for a <u>Specific Use Permit (SUP)</u> for Residential Infill in an *Established Subdivision* on a 0.1650-acre parcel of land identified as Lot 910-A0 of Rockwall Lake Estates #2 Addition, City of Rockwall, Rockwall County, Texas, zoned Planned Development District 75 (PD-75) for Single Family 7 (SF-7) District, addressed as 178 Lynne Drive, and take any action necessary **(2nd Reading)**.
- **4.** Consider approval of a resolution fixing the rates to be charged for use of facilities at the city's municipal airport, and take any action necessary.
- 5. Consider approval of a resolution calling for a General Election to be held within the City of Rockwall on May 3, 2025 for the purpose of electing a mayor and city council members for Places 1, 3 and 5, each for two-year terms, and take any action necessary.

Councilmember McCallum moved to approve the entire Consent Agenda (#s 1, 2, 3, 4, and 5). Councilmember Moeller seconded the motion. The ordinance captions were read as follows:

CITY OF ROCKWALL ORDINANCE NO. <u>25-07</u>

AN ORDINANCE OF THE CITY COUNCIL OF THE CITY OF ROCKWALL, TEXAS AMENDING PLANNED DEVELOPMENT DISTRICT 50 (PD-50) [ORDINANCE NO. 23-60] AND THE UNIFIED DEVELOPMENT CODE [ORDINANCE NO. 20-02] OF THE CITY OF ROCKWALL, AS HERETOFORE AMENDED, FOR THE PURPOSE OF AMENDING PLANNED DEVELOPMENT DISTRICT 50 (PD-50) TO INCORPORATE AN ADDITIONAL 0.2010-ACRE PARCEL OF LAND AND TO ALLOW THE CHURCH/HOUSE OF WORSHIP LAND USE TO BE PERMITTED BY A SPECIFIC USE PERMIT (SUP) WITHIN THE SUBJECT PROPERTY, BEING A 21.266-ACRE TRACT OF LAND SITUATED WITHIN THE S. S. McCURRY SURVEY, ABSTRACT NO. 146 AND B. F. BOYDSTON SURVEY, ABSTRACT NO. 14, CITY OF ROCKWALL, ROCKWALL COUNTY, TEXAS AND MORE FULLY DESCRIBED HEREIN BY *EXHIBIT 'A'* AND DEPICTED IN *EXHIBIT 'B'* OF THIS ORDINANCE; PROVIDING FOR SPECIAL CONDITIONS; PROVIDING FOR A PENALTY OF A FINE NOT TO EXCEED THE SUM OF TWO THOUSAND DOLLARS (*\$2,000.00*) FOR EACH OFFENSE; PROVIDING FOR A SEVERABILITY CLAUSE; PROVIDING FOR A REPEALER CLAUSE; PROVIDING FOR AN EFFECTIVE DATE.

CITY OF ROCKWALL ORDINANCE NO. <u>25-08</u> SPECIFIC USE PERMIT NO. <u>S-353</u>

AN ORDINANCE OF THE CITY COUNCIL OF THE CITY OF ROCKWALL, TEXAS, AMENDING PLANNED DEVELOPMENT DISTRICT 75 (PD-75) [ORDINANCE NO. 16-01] AND THE UNIFIED DEVELOPMENT CODE (UDC) [ORDINANCE NO. 20-02] OF THE CITY OF ROCKWALL, ROCKWALL COUNTY, TEXAS, AS PREVIOUSLY AMENDED, SO AS TO GRANT A SPECIFIC USE PERMIT (SUP) FOR RESIDENTIAL INFILL IN AN ESTABLISHED SUBDIVISION TO ALLOW THE CONSTRUCTION OF A SINGLE-FAMILY HOME ON A 0.1650-ACRE PARCEL OF LAND, IDENTIFIED AS LOT 910-A0 OF THE ROCKWALL LAKE ESTATES #2 ADDITION, CITY OF ROCKWALL, ROCKWALL COUNTY, TEXAS; AND MORE SPECIFICALLY DESCRIBED AND DEPICTED IN *EXHIBIT 'A'* OF THIS ORDINANCE; PROVIDING FOR SPECIAL CONDITIONS; PROVIDING FOR A PENALTY OF FINE NOT TO EXCEED THE SUM OF TWO THOUSAND DOLLARS (\$2,000.00) FOR EACH OFFENSE; PROVIDING FOR A SEVERABILITY CLAUSE; PROVIDING FOR A REPEALER CLAUSE; PROVIDING FOR AN EFFECTIVE DATE.

The motion to approve passed by a vote of 7 ayes to 0 nays.

IX. Public Hearing Items

 P2025-001 - Hold a public hearing to discuss and consider a request by the City of Rockwall for the approval of an ordinance abandoning public right-of-way and a <u>Replat</u> for Lot 12, Block A, The Meadows Addition being a 0.306-acre tract of land identified as the Greenbelt & Utility Easement, Block A, Meadows Addition, City of Rockwall, Rockwall County, Texas, zoned Planned Development District 17 (PD-17), and generally located at the terminus of Hail Drive and take any action necessary (1st Reading).

Planning Director, Ryan Miller provided background information on this agenda item. On February 5, 2024, the City Council approved a motion directing staff to proceed with a Right-of-Way Abandonment Program that would abandon certain unimproved rights-of-way in the City of Rockwall, deeding these lands to the adjacent property owners at no cost. The basis of this decision was in accordance with Subsection 311.007, Closing of Street or Alley by Home-Rule Municipality, of Chapter 311, General Provisions Relating to Municipal Streets, of the Texas Transportation Code, which grants a home-rule municipality the power to vacate, abandon, or close a street or alleyway; and, in accordance with Subsection 272.001(b) of the Texas Local Government Code, which provides that land -- including streets or alleys -- owned in fee or used by easement by a political subdivision of the State, may be conveyed, sold or exchanged for less than fair market value with one (1) or more of the abutting property owners who owns the underlying fee. The right-of-way for Hail Drive was dedicated to the City of Rockwall in 1986 with The Meadows subdivision plat, and -- at the time of

dedication -- the property to the south of Hail Drive was vacant. As part of the approval of this subdivision plat, the City required that Hail Drive extend to the vacant property to provide future access; however, when Lynden Park Estates, Phase 1A (the property southeast of Hail Drive) was established on June 10, 1997, no access was provided to the existing Hail Drive, and Hail Drive currently dead ends into the rear yard of the residential property at 153 Southwood Drive. Since the access was never established, this right-of-way is not necessary for the function of the Rockwall Housing Development Corporation or the adjacent residential subdivision. In accordance with the City Council's direction, staff began the process of abandoning this right-of-way on May 29, 2024 by sending the Rockwall Housing Development Corporation a Letter of Intent. Staff received a signed letter of intent from Dennis R. Janssen on July 19, 2024. Once this letter of intent was received, staff engaged with Teague, Nall and Perkins, Inc. to prepare a subdivision plat for the lot entitled Greenbelt & Utility Easement, Block A, Meadows Addition on The Meadows subdivision plat and the abandoned right-of-way. Public notice has been properly given, including placement of this information in the Herald Banner. In addition, the city's Planning & Zoning Commission recently and unanimously recommended approval of this case / item.

Mayor Johannesen opened up the public hearing, asking if anyone would like to speak at this time. There being no one indicating such, he then closed the public hearing.

Mayor Pro Tem Jorif then moved to approve P2025-001. Councilmember Campbell seconded the motion. The ordinance caption was read as follows:

CITY OF ROCKWALL ORDINANCE NO. <u>24-</u>XX

AN ORDINANCE OF THE CITY COUNCIL OF THE CITY OF ROCKWALL, TEXAS, CLOSING, ABANDONING AND VACATING A DEDICATED PUBLIC ALLEYWAY MORE SPECIFICALLY DESCRIBED AND DEPICTED IN *EXHIBIT 'A'* OF THIS ORDINANCE AND CONVEYING THE RIGHT-OF-WAY TO THE ADJACENT PROPERTY OWNERS IN THE MANNER DEPICTED IN THIS ORDINANCE; IDENTIFYING A MUNICIPAL PURPOSE; PROVIDING FOR AN EFFECTIVE DATE.

The motion passed by a vote of 7 ayes to 0 nays.

2. P2025-002 - Hold a public hearing to discuss and consider a request by the City of Rockwall for the approval of an ordinance abandoning public right-of-way and a <u>Final Plat</u> for Lots 1-4, Block A, Fox-Harris Addition being a 1.124-acre tract of land identified as Lots 1 & 2, Block A, Fox Addition; Lot 3 of the Richard Harris No. 3 Addition; and Lot B, Block 48A, B. F. Boydston Addition, City of Rockwall, Rockwall County, Texas, zoned Single-Family 7 (SF-7) District, addressed as 205 & 209 S. Clark Street and 206 & 210 Wade Drive, and take any action necessary (1st Reading)

Planning Director, Ryan Miller provided brief comments concerning this agenda item, which he explained is very similar to the agenda item just above. He shared that this is related to abandoning an unimproved right-of-way that extends from Clark Street to Wade Drive and incorporating the abandoned area into the adjacent properties. It's adjacent to four properties, three of which have single-family homes on them, and one is vacant. Staff has engaged these property owners, and all

four owners have submitted letters of intent agreeing to accept the property. The consulting firm working for the City has prepared appropriate paperwork for this purpose, including quit claim deeds that will be needed. Public notice has been properly given, including placement of this information in the Herald Banner. In addition, the city's Planning & Zoning Commission recently and unanimously recommended approval of this case / item.

Mayor Johannesen opened up the public hearing, asking if anyone would like to speak at this time. There being no one indicating such, he then closed the public hearing.

Mayor Pro Tem Jorif then moved to approve P2025-002. Councilmember Campbell seconded the motion. The ordinance caption was read as follows:

CITY OF ROCKWALL ORDINANCE NO. 24-XX

AN ORDINANCE OF THE CITY COUNCIL OF THE CITY OF ROCKWALL, TEXAS, CLOSING, ABANDONING AND VACATING A DEDICATED PUBLIC ALLEYWAY MORE SPECIFICALLY DESCRIBED AND DEPICTED IN EXHIBIT 'A' OF THIS ORDINANCE AND CONVEYING THE RIGHT-OF-WAY TO THE ADJACENT PROPERTY OWNERS IN THE MANNER DEPICTED IN THIS ORDINANCE; IDENTIFYING A MUNICIPAL PURPOSE; PROVIDING FOR AN EFFECTIVE DATE

The motion to approve passed by a vote of 7 ayes to 0 nays.

- X. Action Items
 - 1. Discuss and consider a status update from the Rockwall Area Chamber of Commerce regarding Hotel Occupancy Tax ("HOT") funding received from the City and regarding programs offered through the Convention & Visitors Bureau on behalf of the City of Rockwall.

Jodi Willard, Director of Tourism with the Rockwall Area Chamber of Commerce came forth and briefed the Council on various events, conferences and marking efforts, all of which have been aimed to promote tourism within the City of Rockwall and identifying it as a local travel / visitor destination. Council thanked Mrs. Willard for her report. No action was taken as a result of her briefing.

- XI. City Manager's Report, Departmental Reports and Related Discussions Pertaining To Current City Activities, Upcoming Meetings, Future Legislative Activities, and Other Related Matters.
 - **1.** Building Inspections Department Monthly Report
 - 2. Fire Department Monthly Report
 - **3.** Parks & Recreation Department Monthly Report
 - 4. Police Department Monthly Report
 - **5.** Sales Tax Historical Comparison
 - **6.** Water Consumption Historical Statistics

There being no questions concerning monthly reports, City Manager Mary Smith indicated that staff member, Laura Perez will be notifying Council members via email of various upcoming events. She asked that they each please watch their email and reply accordingly.

XII. Adjournment

Mayor Johannesen adjourned the meeting at 6:17 p.m.

PASSED AND APPROVED BY THE CITY COUNCIL OF THE CITY OF ROCKWALL, TEXAS ON THIS <u>18th</u> DAY OF <u>FEBRUARY</u>, <u>2025</u>.

ATTEST:

TRACE JOHANNESEN, MAYOR

KRISTY TEAGUE, CITY SECRETARY

CITY OF ROCKWALL

ORDINANCE NO. 25-09

AN ORDINANCE OF THE CITY COUNCIL OF THE CITY OF ROCKWALL, TEXAS, CLOSING, ABANDONING AND VACATING A DEDICATED PUBLIC ALLEYWAY MORE SPECIFICALLY DESCRIBED AND DEPICTED IN *EXHIBIT* 'A' OF THIS ORDINANCE AND CONVEYING THE RIGHT-OF-WAY TO THE ADJACENT PROPERTY OWNERS IN THE MANNER DEPICTED IN THIS ORDINANCE; IDENTIFYING A MUNICIPAL PURPOSE; PROVIDING FOR AN EFFECTIVE DATE.

WHEREAS, Subsection 311.007, *Closing of Street or Alley by Home-Rule Municipality*, of Chapter 311, *General Provisions Relating to Municipal Streets*, of the Texas Transportation Code grants a home-rule municipality the powers to vacate, abandon, or close a street or alleyway; and,

WHEREAS, Section 272.001(b) of the Texas Local Government Code provides that land -- *including streets or alleys* -- owned in fee or used by easement by a political subdivision of the state, may be conveyed, sold or exchanged for less than fair market value with one or more of the abutting property owners who own the underlying fee; and,

WHEREAS, the City of Rockwall currently incurs costs annually associated with the maintenance (*i.e. mowing*) of the dedicated public alleyway – *described and depicted in Exhibit 'A' of this ordinance* -- which is currently unimproved; and,

WHEREAS, the City Council of the City of Rockwall has determined that the dedicated public alleyway -- *described and depicted in Exhibit 'A' of this ordinance* -- is no longer needed for public purposes, and finds that it is in the best interest of the City to convey the alleyway to the adjacent and abutting property owners -- *in the manner depicted in this ordinance*; and,

WHEREAS, with proper notice to the public, a public hearing was held on <u>February 3, 2025</u> at a meeting of the City Council of the City of Rockwall, during which all interested parties and citizens were allowed to appear and be heard; and,

WHEREAS, the City of Rockwall has determined that it is feasible and advantageous to abandon this City property subject to the terms and conditions set forth below.

NOW, THEREFORE, BE IT ORDAINED BY THE CITY COUNCIL OF THE CITY OF ROCKWALL, TEXAS:

SECTION 1. PROPERTY. The *Property* shall be as described and depicted in *Exhibit* 'A' of this ordinance, and shall be incorporated by reference herein.

SECTION 2. QUITCLAIM. Section 272.001(b) of the Texas Local Government Code allows the City the power to convey city-owned property at less than fair market value to the abutting property owners. The Mayor of the City of Rockwall or the City Manager, as the case may be, are authorized to quitclaim the *Property* described in *Section 1* hereof to the abutting property owner upon the approval of this ordinance.

SECTION 3. LIMITATIONS. The abandonment of the *Property* shall extend only to the public right, title and easement in and to the tracts of land described and depicted in *Exhibit* 'A' of this ordinance, and shall be construed only to that interest the governing body of the City may legally and lawfully abandon.

SECTION 4. MUNICIPAL PURPOSE. The *Property* described in *Section 1*, save and except the municipal utility easements located thereon, is no longer needed for municipal purposes and it is in the public interest of the City, to abandon said described portions of the right-of-way as depicted in *Exhibit* 'A' to the adjacent and abutting property owners.

SECTION 5. SCOPE. That the abandonment provided for herein shall extend only to the public right, title and easement in and to the tracts of land described in *Section 1* of this ordinance, and shall be construed only to that interest the governing body of the City of Rockwall may legally and lawfully abandon.

SECTION 6. EXCEPTIONS. In addition to the express reservations provided for in *Section 1* hereof, the conveyance is made subject to any and all valid, conditions, easements, restrictions and the like, whether record or not in the real property records of Rockwall County Texas.

SECTION 7. INCORPORATION OF RECITALS. The City Council finds the recitals contained in the preamble to this *Ordinance* are true and correct and incorporates them as findings of fact.

SECTION 8. SAVINGS CLAUSE. If any section or provision of this ordinance or the application of that section or provision to any person, firm, corporation, situation or circumstance is for any reason judged invalid, the adjudication shall not affect any other section or provision of this ordinance or the application of any other section or provision to any other person, firm, corporation, situation or circumstance, and the City Council declares that it would have adopted the valid portions and applications of the ordinance without the invalid parts and to this end the provisions of this ordinance shall remain in full force and effect.

SECTION 9. REPEALING ORDINANCES IN CONFLICT. All ordinances or parts of ordinances in conflict herewith are hereby repealed to the extent of such conflict.

SECTION 10. EFFECTIVE DATE. This *Ordinance* shall be effective immediately following its passage and approval by the City Council.

PASSED AND APPROVED BY THE CITY COUNCIL OF THE CITY OF ROCKWALL, TEXAS, THIS THE <u>18TH</u> DAY OF <u>FEBRUARY</u>, <u>2025</u>.

Trace Johannessen, Mayor

ATTEST:

Kristy Teague, City Secretary


APPROVED AS TO FORM:

Frank J. Garza, City Attorney

1st Reading: <u>February 3, 2025</u>

2nd Reading: February 18, 2025

Exhibit 'A' Abandonment and Conveyance of Right-of-Way to the Adjacent and Abutting Property Owners



CITY OF ROCKWALL

ORDINANCE NO. 25-10

AN ORDINANCE OF THE CITY COUNCIL OF THE CITY OF ROCKWALL, TEXAS, CLOSING, ABANDONING AND VACATING A DEDICATED PUBLIC ALLEYWAY MORE SPECIFICALLY DESCRIBED AND DEPICTED IN *EXHIBIT* 'A' OF THIS ORDINANCE AND CONVEYING THE RIGHT-OF-WAY TO THE ADJACENT PROPERTY OWNERS IN THE MANNER DEPICTED IN THIS ORDINANCE; IDENTIFYING A MUNICIPAL PURPOSE; PROVIDING FOR AN EFFECTIVE DATE.

WHEREAS, Subsection 311.007, *Closing of Street or Alley by Home-Rule Municipality*, of Chapter 311, *General Provisions Relating to Municipal Streets*, of the Texas Transportation Code grants a home-rule municipality the powers to vacate, abandon, or close a street or alleyway; and,

WHEREAS, Section 272.001(b) of the Texas Local Government Code provides that land -- *including streets or alleys* -- owned in fee or used by easement by a political subdivision of the state, may be conveyed, sold or exchanged for less than fair market value with one or more of the abutting property owners who own the underlying fee; and,

WHEREAS, the City of Rockwall currently incurs costs annually associated with the maintenance (*i.e. mowing*) of the dedicated public alleyway – *described and depicted in Exhibit 'A' of this ordinance* -- which is currently unimproved; and,

WHEREAS, the City Council of the City of Rockwall has determined that the dedicated public alleyway -- *described and depicted in Exhibit 'A' of this ordinance* -- is no longer needed for public purposes, and finds that it is in the best interest of the City to convey the alleyway to the adjacent and abutting property owners -- *in the manner depicted in this ordinance*; and,

WHEREAS, with proper notice to the public, a public hearing was held on <u>February 3, 2025</u> at a meeting of the City Council of the City of Rockwall, during which all interested parties and citizens were allowed to appear and be heard; and,

WHEREAS, the City of Rockwall has determined that it is feasible and advantageous to abandon this City property subject to the terms and conditions set forth below.

NOW, THEREFORE, BE IT ORDAINED BY THE CITY COUNCIL OF THE CITY OF ROCKWALL, TEXAS:

SECTION 1. PROPERTY. The *Property* shall be as described and depicted in *Exhibit* 'A' of this ordinance, and shall be incorporated by reference herein.

SECTION 2. QUITCLAIM. Section 272.001(b) of the Texas Local Government Code allows the City the power to convey city-owned property at less than fair market value to the abutting property owners. The Mayor of the City of Rockwall or the City Manager, as the case may be, are authorized to quitclaim the *Property* described in *Section 1* hereof to the abutting property owner upon the approval of this ordinance.

SECTION 3. LIMITATIONS. The abandonment of the *Property* shall extend only to the public right, title and easement in and to the tracts of land described and depicted in *Exhibit* 'A' of this ordinance, and shall be construed only to that interest the governing body of the City may legally and lawfully abandon.

SECTION 4. MUNICIPAL PURPOSE. The *Property* described in *Section 1*, save and except the municipal utility easements located thereon, is no longer needed for municipal purposes and it is in the public interest of the City, to abandon said described portions of the right-of-way as depicted in *Exhibit* 'A' to the adjacent and abutting property owners.

SECTION 5. SCOPE. That the abandonment provided for herein shall extend only to the public right, title and easement in and to the tracts of land described in *Section 1* of this ordinance, and shall be construed only to that interest the governing body of the City of Rockwall may legally and lawfully abandon.

SECTION 6. EXCEPTIONS. In addition to the express reservations provided for in *Section 1* hereof, the conveyance is made subject to any and all valid, conditions, easements, restrictions and the like, whether record or not in the real property records of Rockwall County Texas.

SECTION 7. INCORPORATION OF RECITALS. The City Council finds the recitals contained in the preamble to this *Ordinance* are true and correct and incorporates them as findings of fact.

SECTION 8. SAVINGS CLAUSE. If any section or provision of this ordinance or the application of that section or provision to any person, firm, corporation, situation or circumstance is for any reason judged invalid, the adjudication shall not affect any other section or provision of this ordinance or the application of any other section or provision to any other person, firm, corporation, situation or circumstance, and the City Council declares that it would have adopted the valid portions and applications of the ordinance without the invalid parts and to this end the provisions of this ordinance shall remain in full force and effect.

SECTION 9. REPEALING ORDINANCES IN CONFLICT. All ordinances or parts of ordinances in conflict herewith are hereby repealed to the extent of such conflict.

SECTION 10. EFFECTIVE DATE. This *Ordinance* shall be effective immediately following its passage and approval by the City Council.

PASSED AND APPROVED BY THE CITY COUNCIL OF THE CITY OF ROCKWALL, TEXAS, THIS THE <u>18TH DAY OF FEBRUARY</u>, <u>2025</u>.

Trace Johannesen, Mayor

ATTEST:

Kristy Teague, City Secretary


APPROVED AS TO FORM:

Frank J. Garza, City Attorney

1st Reading: <u>February 3, 2025</u>

2nd Reading: February 18, 2025

Exhibit 'A' Abandonment and Conveyance of Right-of-Way to the Adjacent and Abutting Property Owners





MEMORANDUM

TO:	Mayor and City Council Members
FROM:	Misty Farris, Purchasing Agent
DATE:	February 18, 2025
SUBJECT:	Purchase 2 vehicles for Street Department

Summary/Background Information

Approved in the Street Department operating budget is \$130,000 to purchase 2 new vehicles. As in the past, City vehicles will be ordered using the Texas Association of School Boards' Buy Board and TIPS (The Interlocal Purchasing System) purchasing cooperatives contract for vehicles. As a member and participant in these cooperatives, the City has met all formal bidding requirements pertaining to the purchase of each vehicle.

FY 2025 Approved Vehicles

Department	Vehicle		Cost	Vendor
Streets Streets	Chevrolet Silverado 2500 Chevrolet Silverado 3500 Total	\$ \$ \$	66,200.25 68,770.25 134,970.50	Lake Country Chevrolet Lake Country Chevrolet

Action Needed

Council is asked to consider approving the new vehicle orders as listed above to Lake Country Chevrolet for \$134,970.50 and authorize the City Manager to execute purchase orders for these new vehicles.

ATTACHMENTS:

None



MEMORANDUM

TO:	Mary	Smith,	City	Manager
		••••••		

FROM: Amy Williams, P.E., Director of Public Works/City Engineer

DATE: February 18, 2025

SUBJECT: SH 276 Construction – Utility Relocation Project

The Texas Department of Transportation (TXDOT) is designing the expansion of SH 276 from FM 549 to the Hunt County line. Before construction begins on SH 276, the City will need to relocate any existing City maintained water and wastewater lines that will be in conflict with the proposed construction.

The City hired Birkhoff, Hendricks, & Carter, L.L.P. to provide the engineering design and specifications for the Project. Staff received seven (7) bids for these construction projects through the bidding process which opened up on February 6, 2025. The low bidder was J&L Construction, LLC, with a bid of \$2,509,771.00. This project has a construction contingency of \$370,000 to be added to the bid. The engineering consultants have verified the references for J&L Construction and provided a letter of recommendation.

Staff requests the City Council consider approving the construction contract for the *SH* 276 Utility Relocation Project, and authorize the City Manager to execute a contract with J&L Construction, in an amount of \$2,509,771.00 and \$370,000 in construction contingency to be paid for out of the 2024 Water & Sewer Bonds, and take any action necessary.

If you have any questions, please advise.

AJW Attachments

Cc:

Jonathan Browning, P.E., CFM, Assistant City Engineer File

BIRKHOFF, HENDRICKS & CARTER, L.L.P. PROFESSIONAL ENGINEERS

11910 Greenville Ave., Suite 600

Dallas, Texas 75243

Phone (214) 361-7900

www.bhcllp.com

CRAIG M. KERKHOFF, P.E., C.F.M. GARY C. HENDRICKS, P.E., R.P.L.S JOE R. CARTER, P.E. ANDREW MATA, JR., P.E. DEREK B. CHANEY, P.E., R.P.L.S. JUSTIN R. IVY, P.E. COOPER E. REINBOLD, P.E. CHASE CRAWFORD, R.P.L.S.

February 13, 2025

Mrs. Amy Williams, P.E. Director of Public Works & City Engineer City of Rockwall 385 S. Goliad Street Rockwall, Texas 75087

Re: S.H. 276 Utility Relocations Bid Award Recommendation

Dear Mrs. Williams:

Sealed bids were received at 2:00 p.m., Thursday, February 6, 2025, for the S.H. 276 Utility Relocations project. Seven (7) bids were received. We have checked the bids, and identified mathematical errors in two bids, including that of the lowest apparent bidder. However, the corrections resulting from these errors had no impact on the order of bids in comparison to the "as-read" bid results. We are enclosing a copy of the bid summary and bid tabulation for the City's files. The lowest responsible bid was submitted by J&L Construction, LLC, in the amount of \$2,509,771.00.

We have reviewed the statement of qualifications and project references provided, and find that J&L Construction, LLC has a record of satisfactorily completing projects of a similar scope and size as this project. Accordingly, based on the contractor's information provided to us, it is recommended that the City Council accept the bid from J&L Construction, LLC, and award them a construction contract in the amount of \$2,509,771.00 for the S.H. 276 Utility Relocations project.

We are available to discuss our recommendation further at your convenience.

Sincerely,

Derek B. Chaney, P.E., R.P.L.S.

Enclosures

cc: Mr. Jonathan Browning, P.E., CFM

City of Rockwall SH 276 Utility Relocations

<u>BID SUMMARY</u> Bids Received at 2:00 p.m., Thursday, February 6, 2025

	<u>Contractor</u>	<u>Total A</u>	<u>mount Bid</u>
1.	J & L Construction LLC 2220 San Jacinto Blvd Suite 320 Denton, TX 75206 Luis Asencio 940-629-3571	\$	2,509,771.00
2.	Wilson Contractor Services, LLC 3985 Mingo Rd Denton, TX 76208 A.A. Martinez 940-243-1174	\$	2,561,274.32
3.	Pittard Construction Company 190 E. Stacy Rd. #306-306 Allen, TX 75002 Rob Pittard 903-818-2447	\$	2,578,538.15
4.	Alltex Site Services, LLC 10553 FM 1390 Scurry, TX 75158 Corey Huddleston 214-354-8357	\$	2,751,621.50
5.	Maya Underground Contractors LLC 5682 Pecan Place Dr. McKinney, TX 75071 Osa Gaisoa 469-343-9597	\$	2,898,887.00
6.	FM Utilities LLC 4911 Redbird Trail Midlothian, TX 76065 Francisco Mata 469-612-5081	\$	2,964,503.33
7.	Canary Construction 802 N. Kealy Ave, Suite 101 Lewisville, TX 75057 Wayne Borstad 469-464-3823	\$	4,982,833.00



MEMORANDUM

то:	Mayor and Council Members
FROM:	Hotel Occupancy Tax Sub-Committee Members Mary Smith, City Manager
DATE:	February 14, 2025
SUBJECT:	Funding Requests – Oasis and Boys Girls Club

While included in the original HOT Grant requests the HOT subcommittee requested additional information and took additional time to consider larger requests.

Oasis Pickleball will be hosting many large tournaments and clinics which are attended by people who travel from outside the area. Local hoteliers have attested to their increased occupancy levels during these tournaments. Their original request was for \$79,100.

Boys and Girls Club Duck Regatta has grown over the years and the addition of the Jeep owner's groups have greatly benefited attendance at the event and the organizations are planning to further that relationship to grow the event even further. Their original request was \$75,000.

Prior to Council action on the above, the Hotel Occupancy Tax budget is as follows:

Fund Balance carried forward	\$3,470,000
Budgeted Revenues	2,000,000
Previously Allocated Funding	<u>(1,364,400)</u>
Projected Fund Balance	\$4,105,600

Subcommittee members Campbell, Lewis, and McCallum recommend funding both Oasis Pickleball and the BGC Duck Regatta in the amount of \$60,000.

Council is asked to consider approving the funds as recommended by the subcommittee and authorizing the City Manager to execute the agreement with the organization.



CITY OF ROCKWALL CITY COUNCIL CASE MEMO

PLANNING AND ZONING DEPARTMENT

385 S. GOLIAD STREET • ROCKWALL, TX 75087 PHONE: (972) 771-7745 • EMAIL: PLANNING@ROCKWALL.COM

TO:	Mayor and City Council
DATE:	February 18, 2025
APPLICANT:	Lee Wickland; Wickland's Sweets Connection
CASE NUMBER:	Z2025-002; Specific Use Permit for a General Retail Store and Limited Service Restaurant at 907 N. Goliad Street

SUMMARY

Hold a public hearing to discuss and consider a request by Lee Wickland of Wickland's Sweet Connection on behalf of Windy Busher of Revive for the approval of a <u>Specific Use Permit (SUP)</u> for a General Retail Store and Limited Service Restaurant on a 0.1617-acre parcel of land identified as Lot 1, Block 1, Henry Addition, City of Rockwall, Rockwall County, Texas, zoned Planned Development District 50 (PD-50) for Residential Office (RO) District land uses, situated within the North Goliad Corridor Overlay (NGC OV) District, addressed as 907 N. Goliad Street, and take any action necessary.

BACKGROUND

The subject property was annexed prior to 1934 based on the April 1934 Sanborn Maps. According to the Rockwall County Appraisal District (RCAD) there is a 1,012 SF *Office Building* located on the subject property, that was formerly a single-family home constructed in 1950. According to the January 3, 1972 zoning map, the subject property was zoned Single-Family 2 (SF-2) District. The zoning designation of the subject property changed from a Single-Family 2 (SF-2) District sometime between January 3, 1972 and January 22, 1982 based on the City's historic zoning maps. The zoning designation of the subject property changed from a Single-Family 3 (SF-3) District to a Single-Family 7 (SF-7) District sometime between January 22, 1982 and May 16, 1983 based on the City's historic zoning maps. On August 20, 2007, the City Council approved a zoning change [*Case No. Z2007-018; Ordinance No. 07-29*] that incorporate the subject property into Planned Development District 50 (PD-50). Since the property has been within Planned Development District 50 (PD-50). Since the property has been within Planned Development District 50 (PD-50). Since the property has been within Planned Development District 50 (PD-50). Since the property has been within Planned Development District 50 (PD-50), the ordinance has been amended four (4) times [*Ordinance No. 16-15, 17-19, 23-60, & 25-07*] in order to establish new permitted uses within the district.

PURPOSE

The applicant -- Lee Wickland of Wickland's Sweet Connection -- is requesting the approval of a Specific Use Permit (SUP) to allow a General Retail Store and Limited Service Restaurant in a Residential Office (RO) District on the subject property.

ADJACENT LAND USES AND ACCESS

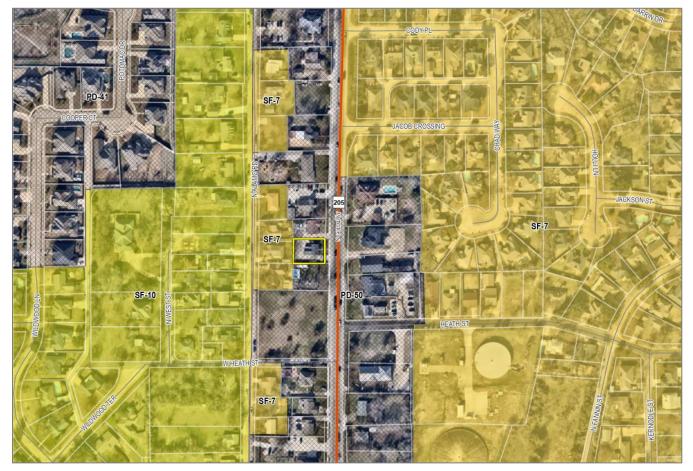
The subject property is addressed as 907 N. Goliad Street. The land uses adjacent to the subject property are as follows:

- <u>North</u>: Directly north of the subject property is a 0.1303-acre parcel of land (*i.e. Lot 1, Block 1, Misty Addition*) developed with an 1,184 SF Office Building. Beyond this is a 0.29710-acre parcel of land (*i.e. Lot 3, Block A, Adams Addition*) developed with 2,068 SF Medical Office Building. Following this is a 0.497-acre parcel of land (*i.e. Part of Block 29, Garner Addition*) developed with an 2,398 SF Office Building. North of this is a 0.30-acre parcel of land (*i.e. Part of Block 29, Garner Addition*) developed with a 906 SF single-family home. All of these properties are zoned Planned Development District 50 (PD-50) for Residential Office (RO) District land uses.
- <u>South</u>: Directly south of the subject property are two (2) vacant parcels of land (*i.e. Blcok 29 & Part of Block 27, Garner Addition*). Beyond this is W. Heath Street, which is identified as a R2 (*i.e. residential, two [2] lane, undivided roadway*) on the Master Thoroughfare Plan contained in the OURHometown Vision 2040 Comprehensive Plan.

Following this is a 0.30-acre parcel of land (*i.e. Lot 2, Block A, Amick Addition*) developed with a 1,314 SF singlefamily home. South of this is a 0.1376-acre parcel of land (*i.e. Block 24B, Amick Addition*) developed with a 1,156 SF single-family home. All of these properties are zoned Planned Development District 50 (PD-50) for Residential Office (RO) District land uses.

- *East*: Directly east of the subject property is N. Goliad Street [*SH-205*], which is classified as a A5D (*i.e. arterial, five [5] lane, divided roadway*) on the City's Master Thoroughfare Plan contained in the OURHometown Vision 2040 Comprehensive Plan. Beyond this are two (2) parcels of land (*i.e. Tract 16, Block A, Steele Addition; Lot 1, Block A, Heavenly Hands Birthing Center PLLC Addition*) developed with Office and Medical Office Buildings, zoned Planned Development District 50 (PD-50) for Residential Office (RO) District land uses. Following this is the North Town Addition, which is comprised of 41 single-family homes that are zoned Single-Family 7 (SF-7) District.
- <u>West</u>: Directly west of the subject property is a 0.1810-acre parcel of land (*i.e. Part of Block 27, Garner Addition*) developed with a 1,183 SF single-family home, zoned Single-Family 7 (SF-7) District. Beyond this is N. Alamo Road, which is classified as a *Minor Collector* on the City's Master Thoroughfare Plan contained in the OURHometown Vision 2040 Comprehensive Plan. Following this are three (3) parcels of land (*i.e. Lots 2, 3, & 6, Block 5, Garner Addition*) developed within single-family homes, zoned Single-Family 10 (SF-10) District. West of this is N. West Street, which is identified as a R2 (*i.e. residential, two [2] lane, undivided roadway*) on the Master Thoroughfare Plan contained in the OURHometown Vision 2040 Comprehensive Plan.

<u>MAP 1</u>: LOCATION MAP <u>YELLOW</u>: SUBJECT PROPERTY



CHARACTERISTICS OF THE REQUEST

The applicant has submitted an application and a zoning exhibit requesting a Specific Use Permit (SUP) for a *General Retail Store* and *Limited Service Restaurant* on the subject property. According to the Rockwall Central Appraisal District (RCAD) there is an existing 1,012 SF *Office Building* situated on the subject property. Within this building the applicant has medical

offices for an aesthetician business (*i.e. Revive Aesthetics*). As part of the applicant's operations, they are requesting to allow a *General Retail Store* and *Limited Service Restaurant*. The applicant has indicated that the general retail component will sell merchandise related to the aesthetician business, and the restaurant will sell pre-made baked goods (*i.e. cookies, cupcakes, chocolates*). Both of these components will serve the clients of the aesthetician business. Staff has included all of the applicant's submitted materials in the attached packet for the Planning and Zoning Commission and City Council's review.

CONFORMANCE WITH THE CITY'S CODES

Subsection 02.02(F), *Retail and Personal Service Land Uses*, of Article 13, *Definitions*, of the Unified Development Code (UDC), defines a *General Retail Store* as "(a) facility or area for the retail sale of general merchandise or food to the public for direct consumption and not for wholesale." In this case, the applicant's proposed use falls under this classification. In addition, Subsection 02.01(96), *Restaurant, Limited Service*, of Article 13, *Definitions*, of the Unified Development Code (UDC), defines a *Limited Service Restaurant* as "(a) building or portion of a building, where the primary business is the on-premises sale of prepared food where patrons generally order or select items and pay before eating…" and does not have table service. In this case, the applicant's proposed use falls under this classification as well. According to the *Permissible Use Charts* contained in Article 04, *Permitted Uses*, of the Unified Development Code (UDC), a *General Retail Store* and a *Limited Service Restaurant* require a Specific Use Permit (SUP) in a Residential Office (RO) District. The purpose of this requirement is to acknowledge that the *General Retail Store* and *Limited Service Restaurant* land uses are <u>not</u> appropriate within all of the City's commercial areas, and that the City Council should have discretionary oversite with regard to this land use and their impacts within these types of districts.

STAFF ANALYSIS

According to Subsection 02.02, Specific Use Permits (SUP), of Article 11, Development Applications and Review Procedures, of the Unified Development Code (UDC), "(t)he purpose of a Specific Use Permit (SUP) is to allow discretionary consideration of certain uses that would typically be considered incompatible within certain locations of a zoning district." In review of the surrounding land uses with Planned Development District (PD-50), there are other General Retail Stores [Ordinance No. 15-03, 17-40, 20-28, 20-29, & 21-08] and Restaurants [Ordinance No. 04-46, 17-21], that have been approved through the Specific Use Permit (SUP) process. Based on this, the proposed General Retail Store and Limited Service Restaurant would not be the only deviation with Planned Development District 50 (PD-50). In addition, the applicant has indicated that the General Retail Store and Limited Service Restaurant will be for the patrons of the aesthetician office and not the general public. All that being said, the approval of a Specific Use Permit (SUP) is a discretionary decision for the City Council pending a recommendation from the Planning and Zoning Commission.

OURHOMETOWN VISION 2040 COMPREHENSIVE PLAN

According to the Land Use Plan contained in the OURHometown Vision 2040 Comprehensive Plan, the subject is situated within the <u>Downtown District</u>. This district includes the North Goliad Corridor, otherwise known as Planned Development District 50 (PD-50). The OURHometwon Vision 2040 Comprehensive Plan describes the <u>Downtown District</u> as "a unique Live/Work corridor that supports a range of small boutiques (*with a SUP*) and offices, and represents a successful adaptive reuse effort by the City." In this case, the applicant is requesting to continue using one (1) of the converted single-family homes as an Office Building, with the addition of a General Retail Store and Limited Service Restaurant. Given that the applicant intends to continue the adaptive reuse of the former single-family home, and not change the building footprint or the exterior of the building, it appears that the intent of the North Goliad Corridor is maintained. That being said, this is a discretionary decision for the City Council pending a recommendation from the Planning and Zoning Commission.

NOTIFICATIONS

On January 22, 2025, staff mailed 106 notices to property owners and occupants within 500-feet of the subject property. In addition, staff notified The Preserve and Caruth Lakes Homeowner's Association (HOA), which are the only HOAs within 1,500-feet of the subject property participating in the Neighborhood Notification Program. Additionally, staff posted a sign on the subject property, and advertised the public hearings in the Rockwall Herald Banner as required by the Unified Development Code (UDC). At this time, staff has not received any notices in regard to the applicant's request.

CONDITIONS OF APPROVAL

If the City Council chooses to approve the applicant's request for a Specific Use Permit (SUP) for a *General Retail Store* and *Limited Service Restaurant* within Planned Development District 50 (PD-50), then staff would propose the following conditions of approval:

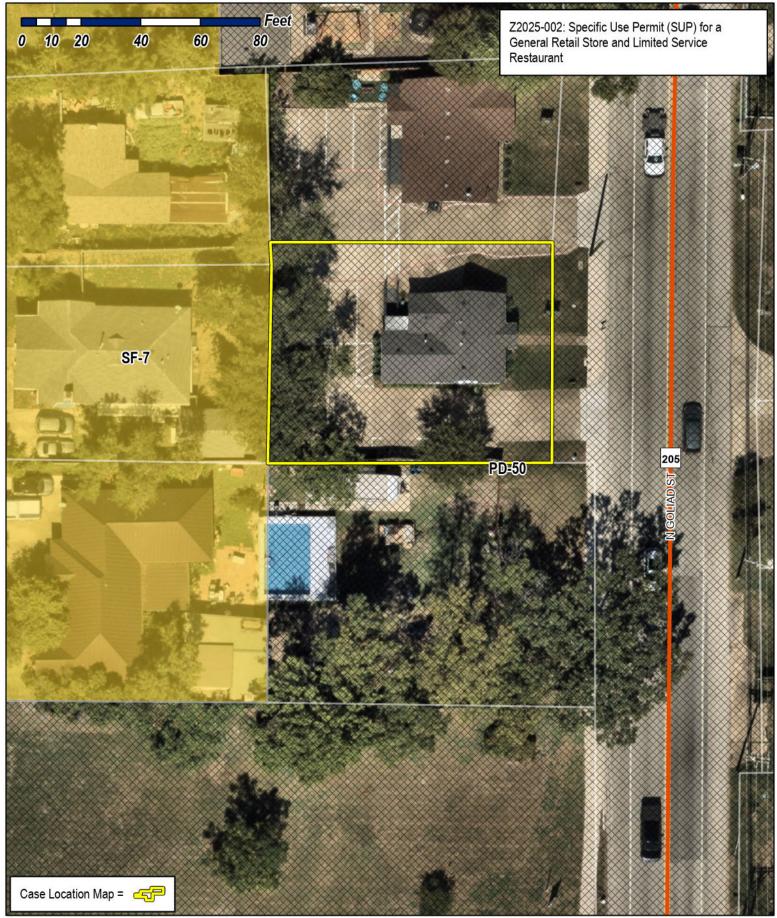
- (1) The applicant shall be responsible for maintaining compliance with the operational conditions contained in the SUP ordinance and which are detailed as follows:
 - (a) The development of the Subject Property shall generally conform to the <u>Floor Plan</u> as depicted in Exhibit 'B' of this ordinance; and
 - (b) The General Retail Store and Limited Service Restaurant shall not occupy more 210 SF of the 1,012 SF Office Building.
- (2) Any construction resulting from the approval of this zoning change shall conform to the requirements set forth by the Unified Development Code (UDC), the International Building Code (IBC), the Rockwall Municipal Code of Ordinances, city adopted engineering and fire codes and with all other applicable regulatory requirements administered and/or enforced by the state and federal government.

PLANNING AND ZONING COMMISSION

On February 11, 2025, the Planning and Zoning Commission approved a motion to recommend approval of the SUP by a vote of 7-0.

	DEVELOPMENT APPLICAT City of Rockwall Planning and Zoning Department 385 S. Goliad Street Rockwall, Texas 75087		CITY UNTIL THE PLANNING DIR SIGNED BELOW. DIRECTOR OF PLANNING: CITY ENGINEER:	DT CONSIDERED ACCEPTED BY THE ECTOR AND CITY ENGINEER HAVE
PLEASE CHECK THE APPROPRIATE BOX BELOW TO INDICATE THE TYPE OF L PLATTING APPLICATION FEES: MASTER PLAT (\$100.00 + \$15.00 ACRE) 1 PRELIMINARY PLAT (\$200.00 + \$15.00 ACRE) 1 FINAL PLAT (\$300.00 + \$20.00 ACRE) 1 REPLAT (\$300.00 + \$20.00 ACRE) 1 AMENDING OR MINOR PLAT (\$150.00) PLAT REINSTATEMENT REQUEST (\$100.00) SITE PLAN APPLICATION FEES: SITE PLAN (\$250.00 + \$20.00 ACRE) 1 AMENDED SITE PLAN/ELEVATIONS/LANDSCAPING PLAN (\$100.00)			APPLICATION FEES: NG CHANGE (\$200.00 + \$15.00 / CIFIC USE PERMIT (\$200.00 + \$1 EVELOPMENT PLANS (\$200.00 APPLICATION FEES: REMOVAL (\$75.00) ANCE REQUEST/SPECIAL EXCE MINING THE FEE, PLEASE USE THE EXAC MOUNT. FOR REQUEST ON LESS THAN Q0 FEE WILL BE ADDED TO THE APPL	ACRE) 1 15.00 ACRE) 1 * 2 + \$15.00 ACRE) 1 EPTIONS (\$100.00) 2 CT ACREAGE WHEN MULTIPLYING BY THE
PROPERTY INFOR ADDRESS SUBDIVISION GENERAL LOCATION	MATION [PLEASE PRINT] 907 N. Gollad S	4	LOT	BLOCK
CURRENT ZONING PROPOSED ZONING ACREAGE	NAND PLATTING INFORMATION [PLEASE PR PD-50 DO CHONNE OTS [CURRENT] ATS: BY CHECKING THIS BOX YOU ACKNOWLEDGE THAT PROVAL PROCESS, AND FAILURE TO ADDRESS ANY OF STAF	CURREN PROPOSE	D USE OF LOTS [PROF	NO LONGER HAS FLEXIBILITY WITH
	IT/AGENT INFORMATION PLEASE PRINT/GHECK evive (Formerly Busice) Uncy Busice con 15 Uncy Busice con 15 Uncy Busice con	C APPLIC NTACT PEF ADDF TY, STATE (PH	ISON Lee Wh RESS 2002 Lon	AB Sull Connection Change Rd. abridge Rd. TX 75126 21-7250
STATED THE INFORMATION "I HEREBY CERTIFY THAT I AN SUBMITTED IN CONTAINED W SUBMITTED IN CONJUNCTION GIVEN UNDER MY HAND AND NOTARY PUBLIC IN AND FOR	ON THIS APPLICATION TO BE TRUE AND CERTIFIED THE FOL THE OWNER FOR THE PURPOSE OF THIS APPLICATION; ALL INF TO COVER THE COST OF THIS APPLICATION, I AS BEE TO COVER THE COST OF THIS APPLICATION, I AGREE TH TO SEAL OF OFFICE ON THIS THE PUBLIC. THE CITY IS ALSO WITH THIS APPLICATION, IF SUCH REPRODUCTION IS ASSOCIATED SEAL OF OFFICE ON THIS THE 14 DAY OF TANK OWNER'S SIGNATORE R THE STATE OF TEXAS	LOWING: FORMATION S EN PAID TO T AT THE CITY O AUTHORIZ ED OR IN RES APPI	SUBMITTED HEREIN IS TRUE AND CO HE CITY OF ROCKWALL ON THIS THE OF ROCKWALL (I.E. "CITY") IS AUTH ED AND PERMITTED TO REPRODU SPONSE TO A REQUEST FOR PUBLIC 2025 MY COMMISSION	DAY OF HORIZED AND PERMITTED TO PROVIDE CE ANY COPYRIGHTED INFORMATION INFORMATION." ERIKA MINJAREZ Notary Public, State of Texas Comm. Expires 12-05-2026 Notary ID-130043029 EXPIRES
DEVEL	OPMENT APPLICATION • CITY OF ROCKUALL • 385 SOUTH	GOLIAD STR	REET • ROCKWALL, TX 75087 • [P]	(972) 771-7745

e:





City of Rockwall Planning & Zoning Department 385 S. Goliad Street Rockwall, Texas 75087 (P): (972) 771-7745 (W): www.rockwall.com

The City of Rockwall GIS maps are continually under development and therefore subject to change without notice. While we endeavor to provide timely and accurate information, we make no guarantees. The City of Rockwall makes no warranty, express or implied, including warranties of merchantability and fitness for a particular purpose. Use of the information is the sole responsibility of the user.



City of Rockwall The City of Rockwall GIS maps are continually under development and therefore subject to change without notice. While we endeavor to provide Planning & Zoning Department timely and accurate information, we make no guarantees. The City of 385 S. Goliad Street Rockwall makes no warranty, express or implied, including warranties of Rockwall, Texas 75087 merchantability and fitness for a particular purpose. Use of the information (P): (972) 771-7745 (W): www.rockwall.com is the sole responsibility of the user. **Caruth Lakes** Feet 187.5 375NUEREY MIDNIGHT PASS (Caruth Ridge 750 ummit 1.125 1,500 0 Estates) AST FORK DR Squabble Creek Tributa STIMSON-ST IARRIS DE KAY-LN **ARCADIA WAY** GANNON HEIGHTSILM DARRIN DR LIVE OAK-ST POTOMAC DR CENTENARY UN CODY PL The Preserve SOUTHWESTERN DR COOPER CT CHAD-WA JACOB CROSSING **NFANNIN-ST** GOLIAD ST JACKSON S **BEDFORD FALLS LN** MLDWOOD LN -N-WEST-ST HEATH-ST SHEPARDS HILL DR W HEATH ST /GHT-TRI CORNELIA ST **KERNODLE ST** 205 N-ALAMO-RD **LILLIAN ST** EARK MARGARET-S Legend 66 **Rockwall HOAs** Subject Property OLIVE'S 1500 Foot Buffer ARCADIA-WAY Z2025-002 **Case Number:** DARRIN JOE-WHITES SUP for Revive Aesthetics Case Name: GENTENARY-LN-CHAD-WAY Case Type: Zoning N-AL-AMO-RD DUTHWESTERN DR TO LEE JACKSON-ST SOUTHWESTERN DR Zoning: Planned Development District 50 GOLIADIS BEDFORD FALLS LN (PD-50) 907 N. Goliad Street Case Address: HEATH-S S WHEATH-S **NASH** -N-FANNIN-KERNODLE-ST CLARK-ST-205 Date Saved: 1/17/2025

For Questions on this Case Call (972) 771-7745

From:	Zavala, Melanie
Cc:	Miller, Ryan; Lee, Henry; Ross, Bethany; Guevara, Angelica
Subject:	Neighborhood Notification Program [Z2025-002]
Date:	Wednesday, January 22, 2025 1:29:05 PM
Attachments:	Public Notice (01.17.2025).pdf HOA Map (01.21.2025).pdf

HOA/Neighborhood Association Representative:

Per your participation in the <u>Neighborhood Notification Program</u>, you are receiving this notice to inform your organization that a zoning case has been filed with the City of Rockwall that is located within 1,500-feet of the boundaries of your neighborhood. As the contact listed for your organization, you are encouraged to share this information with the residents of your subdivision. Please find the attached map detailing the property requesting to be rezoned in relation to your subdivision boundaries. Additionally, below is the summary of the zoning case that will be published in the Rockwall Herald Banner on <u>Friday</u>, January 24, 2025. The Planning and Zoning Commission will hold a public hearing on <u>Tuesday</u>, February 11, 2025 at 6:00 PM, and the City Council will hold a public hearing on <u>Tuesday</u>, February 18, 2025 at 6:00 PM. Both hearings will take place at 6:00 PM at City Hall, 385 S. Goliad, Rockwall, TX 75087.

All interested parties are encouraged to submit public comments via email to <u>Planning@rockwall.com</u> at least 30 minutes in advance of the meeting. Please include your name, address, and the case number your comments are referring to. These comments will be read into the record during each of the public hearings. Additional information on all current development cases can be found on the City's website: <u>https://sites.google.com/site/rockwallplanning/development/development-cases.</u>

Z2025-002:SUP for General Retail Store and Limited Service Restaurant

Hold a public hearing to discuss and consider a request by Lee Wickland of Wickland's Sweet Connection on behalf of Windy Busher of Revive for the approval of a <u>Specific Use Permit (SUP)</u> for a General Retail Store and Limited Service Restaurant on a 0.1617-acre parcel of land identified as Lot 1, Block 1, Henry Addition, City of Rockwall, Rockwall County, Texas, zoned Planned Development District 50 (PD-50) for Residential Office (RO) District land uses, situated within the North Goliad Corridor Overlay (NGC OV) District, addressed as 907 N. Goliad Street, and take any action necessary.

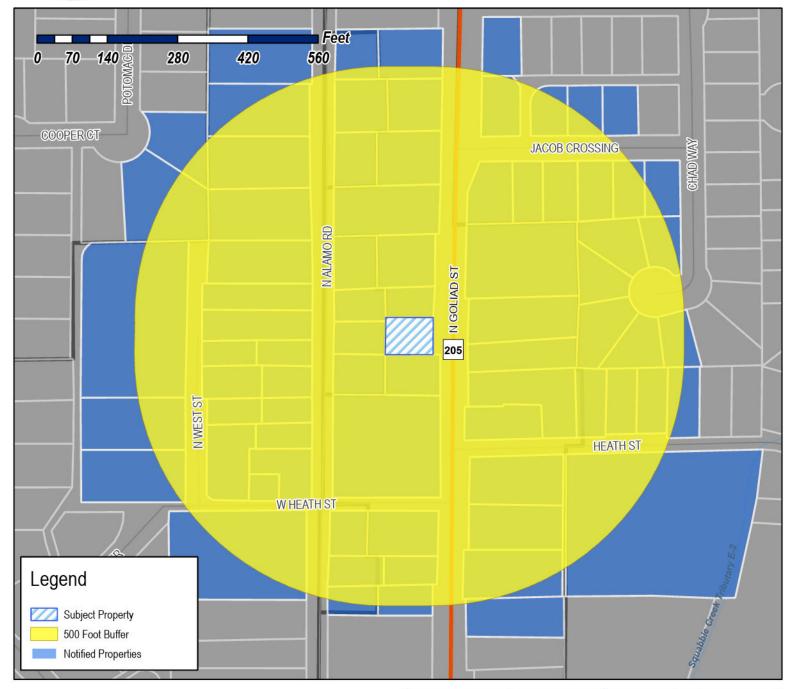
Thank you,

Melanie Zavala

Planning & Zoning Coordinator | Planning Dept.| City of Rockwall 385 S. Goliad Street | Rockwall, TX 75087 <u>Planning & Zoning Rockwall</u> 972-771-7745 Ext. 6568 City of Rockwall

Planning & Zoning Department 385 S. Goliad Street Rockwall, Texas 75087 (P): (972) 771-7745 (W): www.rockwall.com The City of Rockwall GIS maps are continually under development and therefore subject to change without notice. While we endeavor to provide timely and accurate information, we make no guarantees. The City of Rockwall makes no warranty, express or implied, including warranties of merchantability and fitness for a particular purpose. Use of the information is the sole responsibility of the user.





Case Number:Z2025-002Case Name:SUP for Revive AestheticsCase Type:ZoningZoning:Planned Development District 50
(PD-50)Case Address:907 N. Goliad Street

Date Saved: 1/17/2025 For Questions on this Case Call: (972) 771-7745



RESIDENT GOLIAD/HEATH/ALAMO ROCKWALL, TX 75087

HILL TOBY VERN H & ANGELA DAWN 113 E HEATH ST ROCKWALL, TX 75087

GARRISON MONA AND RONALD 119 E HEATH STREET ROCKWALL, TX 75087

> 380 PROPERTY INC 12207 DARK HOLLOW RD ROCKWALL, TX 75087

ESTATE OF DOSVILLE PEOPLES 1410 S GOLIAD ST APT 1707 ROCKWALL, TX 75087

DOUBLE T VENTURES LLC 1500 S KREYMER LN WYLIE, TX 75098

CARLON WILLIAM ANDREW 192 JACOB CROSSING ROCKWALL, TX 75087

> RESIDENT 196 JACOB CROSSING ROCKWALL, TX 75087

VANILLA BEAN PROPERTIES SERIES 5 LLC 2 MANOR COURT HEATH, TX 75032

> RESIDENT 203 JACOB CROSSING ROCKWALL, TX 75087

RESIDENT 100 E HEATH ROCKWALL, TX 75087

RESIDENT 115 E HEATH ST ROCKWALL, TX 75087

HPA TEXAS SUB 2017-1 LLC 120 S RIVERSIDE PLZ STE 2000 CHICAGO, IL 60606

VANDERSLICE R D AND LYNN 1408 S LAKESHORE DR ROCKWALL, TX 75087

ESTATE OF DOSVILLE PEOPLES 1410 S GOLIAD ST APT 1707 ROCKWALL, TX 75087

DOUBLE T VENTURES LLC 1500 S KREYMER LN WYLIE, TX 75098

FRYER WILLIAM L III AND LAUREN S 193 JACOB CROSSING ROCKWALL, TX 75087

CHARLES & JANE SIEBERT LIVING TRUST CHRISTOPHER CHARLES SIEBERT & JANE M SIEBERT - TRUSTEES 199 JACOB XING ROCKWALL, TX 75087

> RESIDENT 200 JACOB CROSSING ROCKWALL, TX 75087

PHILLIPS TERESA 204 JACOB CROSSING ROCKWALL, TX 75087 CALLIER JENNA AND LOGAN 104 RUSH CREEK HEATH, TX 75032

STORY CATHERINE C 117 E HEATH ST ROCKWALL, TX 75087

FITE CENTRE LLC 1200 FRONTIER TRAIL ROCKWALL, TX 75032

VANDERSLICE ROBERT 1408 S LAKESHORE DRIVE ROCKWALL, TX 75087

DOUBLE T VENTURES LLC 1500 S KREYMER LN WYLIE, TX 75098

BARNETT JOSEPH RODNEY & LADONNA 1855 HIDDEN HILLS ROCKWALL, TX 75087

> RESIDENT 194 CODY PLACE ROCKWALL, TX 75087

917 PROPERTIES LLC 2 MANOR COURT HEATH, TX 75032

CITY LIFT STATION 201 E WASHINGTON ST ROCKWALL, TX 75087

RESIDENT 204 W HEATH ST ROCKWALL, TX 75087 NBN COMMERCIAL GROUP LLC 2040 N BELT LINE RD STE 400 MESQUITE, TX 75150

> RESIDENT 208 JACOB CROSSING ROCKWALL, TX 75087

SHIPLEY JASON P & ELIZABETH 212 JACOB XING ROCKWALL, TX 75087

> HOLLON GREGORY D 2778 S FM 549 ROCKWALL, TX 75032

> HARKLAU CAROLINE 312 DARTBROOK ROCKWALL, TX 75087

DAVENPORT RENTAL PROPERTIES - SERIES 200 DARRIN DRIVE 407 CASTLE PINES DRIVE HEATH, TX 75032

> CASTRO MICHAEL AND RENE 700 WINDSONG LN ROCKWALL, TX 75087

> > RESIDENT 806 N GOLIAD ROCKWALL, TX 75087

> > RESIDENT 808 N GOLIAD ROCKWALL, TX 75087

RESIDENT 810 N GOLIAD ROCKWALL, TX 75087 PRITCHETT JOHNETTA 206 W HEATH ST ROCKWALL, TX 75087

ADAMS FAITH INVESTMENT LLC 208 SUMMIT RIDGE ROCKWALL, TX 75087

DAVIS RICHARD S & LYNDELL R 2175 LAKE FOREST DR ROCKWALL, TX 75087

WEST MICHAEL 299 SHENNENDOAH LANE ROCKWALL, TX 75087

RB40 INVESTMENTS LLC 400 CHIPPENDALE DRIVE HEATH, TX 75032

FRENCH MELISSA AND JACOB AARON 5582 YARBOROUGH DR FORNEY, TX 75126

RECSA 911 NORTH GOLIAD STREET SERIES 750 JUSTIN RD ROCKWALL, TX 75087

> RESIDENT 807 N GOLIAD ROCKWALL, TX 75087

> MARTINEZ RAQUEL P 809 N GOLIAD ST ROCKWALL, TX 75087

AOUN PIERRE E 811 N GOLIAD ST ROCKWALL, TX 75087 RESIDENT 207 JACOB CROSSING ROCKWALL, TX 75087

RESIDENT 208 W HEATH ST ROCKWALL, TX 75087

KHATER CHARLES ETUX 2368 E FM 552 ROCKWALL, TX 75087

AUSTIN MICHAEL CAIN 2005 TRUST 301 COOPER COURT ROCKWALL, TX 75087

> TURNER KYLE RADEY 4002 BROWNSTONE CT DALLAS, TX 75204

CANUP DAVID & PATRICIA 602 W RUSK ST ROCKWALL, TX 75087

MASON MARK S & TAMARA M 802 POTOMAC DRIVE ROCKWALL, TX 75087

> LEMMON LANDON & CAITLIN WALKER 808 N ALAMO RD ROCKWALL, TX 75087

SWIERCINSKY LEXUS M 810 N ALAMO RD ROCKWALL, TX 75087

RICKY JOHN SMITH AND DEBORAH KAY SMITH LIVING TRUST - 09/27/2008 AND AS AMENDED AND RESTATED ON 08/22/2016 812 N ALAMO ROAD ROCKWALL, TX 75087 RESIDENT 812 N GOLIAD ROCKWALL, TX 75087

RESIDENT 902 N GOLIAD ROCKWALL, TX 75087

HAM JOSHUA L 905 N ALAMO RD ROCKWALL, TX 75087

WILLIAMS RICKY AND ELIZABETH 906 N ALAMO RD ROCKWALL, TX 75087

> RESIDENT 907 N GOLIAD ST ROCKWALL, TX 75087

HEAVENLY HANDS BIRTHING CENTER PLLC 908 N GOLIAD ST ROCKWALL, TX 75087

> RESIDENT 909 N GOLIAD ROCKWALL, TX 75087

> PERRY RUBY DELL 910 N WEST ST ROCKWALL, TX 75087

> RESIDENT 911 N GOLIAD ROCKWALL, TX 75087

RESIDENT 913 N ALAMO RD ROCKWALL, TX 75087 CAIN JAMES O 815 N ALAMO RD ROCKWALL, TX 75087

MOMSEN KIMBERLY 903 N ALAMO ROAD ROCKWALL, TX 75087

RESIDENT 905 N WEST ST ROCKWALL, TX 75087

TCB CONSTRUCTION GROUP LLC MANNY LOZANO 906 N GOLIAD ST ROCKWALL, TX 75087

> JC GAERLAN LLC 907 NORTH ALAMO ROAD ROCKWALL, TX 75087

MARTINKUS NICOLE 908 N WEST ST ROCKWALL, TX 75087

MCFADIN SARA TERESA 909 N WEST STREET ROCKWALL, TX 75087

WHITE TIMOTHY E 9104 PRIVATE ROAD 2325 TERRELL, TX 75160

JONES PAMELA J 912 N ALAMO RD ROCKWALL, TX 75087

BAXTER JAKE STEPHEN AND CATHERINE ELIZABETH 915 N ALAMO RD ROCKWALL, TX 75087 INGLES CRISTINA LA SAIGNE 901 N ALAMO ROCKWALL, TX 75087

> RESIDENT 904 N GOLIAD ST ROCKWALL, TX 75087

WILLIAMS RICKY AND ELIZABETH 906 N ALAMO RD ROCKWALL, TX 75087

BRIONES RONALD AND THERESA 906 N WEST ROCKWALL, TX 75087

PIERCE CAROLYN AND RUSSELL DAVID 908 N ALAMO RD ROCKWALL, TX 75087

> MOLINA JOE C II 909 N ALAMO ROCKWALL, TX 75087

> ZAVALA VICTOR V 910 N ALAMO RD ROCKWALL, TX 75087

LEWIS BEN 911 N ALAMO ROCKWALL, TX 75087

RESIDENT 912 N GOLIAD ROCKWALL, TX 75087

RESIDENT 915 N GOLIAD ROCKWALL, TX 75087

Page 35 of 76

RESIDENT 917 N ALAMO ROCKWALL, TX 75087

RESIDENT 919 N GOLIAD ROCKWALL, TX 75087

HUDSON SHELI O 923 N ALAMO ROCKWALL, TX 75087

TAILLAC JEAN ANTHONY 944 CHAD WAY ROCKWALL, TX 75087

CORENO FRANCISCO R 951 CHAD WAY ROCKWALL, TX 75087

WOMEN IN NEED INC PO BOX 349 GREENVILLE, TX 75403 RESIDENT 917 N GOLIAD ROCKWALL, TX 75087

BLOCK AMY AND TRAVIS 921 N ALAMO RD ROCKWALL, TX 75087

CHAVEZ ENRIQUE 923 N GOLIAD ST ROCKWALL, TX 75087

RICE JOSHUA M 947 CHAD WAY ROCKWALL, TX 75087

BRUMIT COURTNEY M AND DARREN D 952 CHAD WAY ROCKWALL, TX 75087 MCCROSKEY DEE DEE RAYE 955 CHAD WAY ROCKWALL, TX 75087

BARRY BARBARA 922 N ALAMO RD ROCKWALL, TX 75087

RESIDENT 924 N ALAMO ROCKWALL, TX 75087

PRINGLE PHYLLIS M

948 CHAD WAY

ROCKWALL, TX 75087

918 N ALAMO ROCKWALL, TX 75087

RESIDENT

PUBLIC NOTICE

Property Owner and/or Resident of the City of Rockwall:

You are hereby notified that the City of Rockwall Planning and Zoning Commission and City Council will consider the following application:

Z2025-002: SUP for General Retail Store and Limited Service Restaurant

Hold a public hearing to discuss and consider a request by Lee Wickland of Wickland's Sweet Connection on behalf of Windy Busher of Revive for the approval of a <u>Specific Use Permit (SUP)</u> for a <u>General Retail Store</u> and <u>Limited Service Restaurant</u> on a 0.1617-acre parcel of land identified as Lot 1, Block 1, Henry Addition, City of Rockwall, Rockwall County, Texas, zoned Planned Development District 50 (PD-50) for Residential Office (RO) District land uses, situated within the North Goliad Corridor Overlay (NGC OV) District, addressed as 907 N. Goliad Street, and take any action necessary.

For the purpose of considering the effects of such a request, the Planning and Zoning Commission will hold a public hearing on <u>Tuesday, February 11, 2025 at 6:00</u> <u>PM</u>, and the City Council will hold a public hearing on <u>Tuesday, February 18, 2025 at 6:00 PM</u>. These hearings will be held in the City Council Chambers at City Hall, 385 S. Goliad Street.

As an interested property owner, you are invited to attend these meetings. If you prefer to express your thoughts in writing please return the form to:

Angelica Guevara Rockwall Planning and Zoning Dept. 385 S. Goliad Street Rockwall, TX 75087

You may also email your comments to the Planning Department at planning@rockwall.com. If you choose to email the Planning Department please include your name and address for identification purposes.

Your comments must be received by Tuesday, February 18, 2025 at 4:00 PM to ensure they are included in the information provided to the City Council.

Sincerely,

Ryan Miller, AICP

Director of Planning & Zoning



MORE INFORMATION ON THIS CASE CAN BE FOUND AT: https://sites.google.com/site/rockwallplanning/development/development-cases

- - PLEASE RETURN THE BELOW FORM

Case No. Z2025-002: SUP for General Retail Store and Limited Service Restaurant

Please place a check mark on the appropriate line below:

I am in favor of the request for the reasons listed below.

I am opposed to the request for the reasons listed below.

Name: Address:

Tex. Loc. Gov. Code, Sec. 211.006 (d) If a proposed change to a regulation or boundary is protested in accordance with this subsection, the proposed change must receive, in order to take effect, the affirmative vote of at least three-fourths of all members of the governing body. The protest must be written and signed by the owners of at least 20 percent of either: (1) the area of the lots or land covered by the proposed change; or (2) the area of the lots or land immediately adjoining the area covered by the proposed change and extending 200 feet from that area.

PLEASE SEE LOCATION MAP OF SUBJECT PROPERTY ON THE BACK OF THIS NOTICE

January 13,2025

To Whom It May Concern:

I, Windy Busher (owner). Request an SUP for Restaurant/retail. We are currently using 907 as office/retail space, adjacent to our other business location at 909. We are requesting an SUP (Special use permit) so that we may provide our patrons with a small barista / sweet shop and retail experience. This is an accessory to our primary use. This "Restaurant" / retail will be Limited Service in nature (*i.e. no table service*), and for the use of our primary business's patrons (*i.e. not open to the public*). We currently have an Occupancy Permit in place.

Windy Busher

12181 1,24,01 12141112 deficers 3 10/48/16 Hallran 151×141 LOBBY WORK ROOM 161/2 × 11' "Restaurant USR" (no table service) @total A 1011 @SUP Request=200 A

CITY OF ROCKWALL

ORDINANCE NO. <u>25-XX</u>

SPECIFIC USE PERMIT NO. <u>S-3XX</u>

AN ORDINANCE OF THE CITY COUNCIL OF THE CITY OF ROCKWALL, TEXAS, AMENDING THE UNIFIED DEVELOPMENT CODE (UDC) [ORDINANCE NO. 20-02] OF THE CITY OF ROCKWALL, ROCKWALL COUNTY, TEXAS, AS PREVIOUSLY AMENDED, SO AS TO GRANT A SPECIFIC USE PERMIT (SUP) TO ALLOW A GENERAL RETAIL STORE AND LIMITED SERVICE RESTAURANT ON A 0.1617-ACRE PARCEL OF LAND **IDENTIFIED AS LOT 1, BLOCK 1, HENRY ADDITION, CITY OF** ROCKWALL, ROCKWALL COUNTY, TEXAS; AND MORE SPECIFICALLY DEPICTED AND DESCRIBED IN EXHIBIT 'A' OF THIS ORDINANCE; PROVIDING FOR SPECIAL CONDITIONS; PROVIDING FOR A PENALTY OF FINE NOT TO EXCEED THE SUM OF TWO THOUSAND DOLLARS (\$2,000.00) FOR EACH OFFENSE; PROVIDING FOR A SEVERABILITY CLAUSE: PROVIDING FOR A REPEALER CLAUSE; PROVIDING FOR AN **EFFECTIVE DATE.**

WHEREAS, the City has received a request from Lee Wickland of Wickland's Sweet Connection on behalf of Windy Busher of Revive for the approval of a Specific Use Permit (SUP) to allow a *General Retail Store* and *Limited Service Restaurant* on a 0.1617-acre parcel of land identified as Lot 1, Block 1, Henry Addition, City of Rockwall, Rockwall County, Texas, zoned Planned Development District 50 (PD-50) for Residential Office (RO) District land uses, addressed as 907 N. Goliad Street, and being more specifically depicted and described in *Exhibit 'A'* of this ordinance, which herein after shall be referred to as the *Subject Property* and incorporated by reference herein; and

WHEREAS, the Planning and Zoning Commission of the City of Rockwall and the governing body of the City of Rockwall, in compliance with the laws of the State of Texas and the ordinances of the City of Rockwall, have given the requisite notices by publication and otherwise, and have held public hearings and afforded a full and fair hearing to all property owners generally, and to all persons interested in and situated in the affected area and in the vicinity thereof, the governing body in the exercise of its legislative discretion has concluded that the Unified Development Code (UDC) [Ordinance No. 20-02] of the City of Rockwall should be amended as follows:

NOW, THEREFORE, BE IT ORDAINED BY THE CITY COUNCIL OF THE CITY OF ROCKWALL, TEXAS:

SECTION 1. That the approval of this ordinance shall supersede all requirements stipulated in *Ordinance No. 15-14*;

SECTION 2. The Unified Development Code (UDC) [*Ordinance No. 20-02*] of the City of Rockwall, as heretofore amended, be and the same is hereby amended so as to grant a Specific Use Permit (SUP) to allow a *General Retail Store* and *Limited Service Restaurant* in accordance with Article 04, *Permissible Uses*, of the Unified Development Code (UDC) [*Ordinance No. 20-02*] on the *Subject Property*; and,

SECTION 3. That the Specific Use Permit (SUP) shall be subject to the requirements set forth in

Subsection 04.02, *Residential Office (RO) District*, of Article 05, *District Development Standards*, of the Unified Development Code (UDC) [*Ordinance No. 20-02*] -- *as heretofore amended and may be amended in the futu*re -- and with the following conditions:

3.1 OPERATIONAL CONDITIONS

The following conditions pertain to the operation of the *General Retail Store* and *Limited Service Restaurant* on the *Subject Property* and conformance to these conditions is required for continued operation:

- 1) The development of the *Subject Property* shall generally conform to the <u>*Floor Plan*</u> as depicted in *Exhibit 'B'* of this ordinance.
- 2) The General Retail Store and Limited Service Restaurant shall not occupy more 210 SF of the 1,012 SF Medical Office Building.
- 3) Before the issuance of a new Certificate of Occupancy (CO), a stripping plan must be approved by staff, and be installed by the property owner.

3.2 COMPLIANCE

Approval of this ordinance in accordance with Subsection 02.02, *Specific Use Permits (SUP)* of Article 11, *Development Applications and Review Procedures*, of the Unified Development Code (UDC) will require the *Subject Property* to comply with the following:

 Upon obtaining a Certificate of Occupancy (CO), should the business owner operating under the guidelines of this ordinance fail to meet the minimum operational requirements set forth herein and outlined in the Unified Development Code (UDC), the City may (after proper notice) initiate proceedings to revoke the Specific Use Permit (SUP) in accordance with Subsection 02.02(F), Revocation, of Article 11, Development Applications and Revision Procedures, of the Unified Development Code (UDC) [Ordinance No. 20-02].

SECTION 4. That the official zoning map of the City be corrected to reflect the changes in zoning described herein.

SECTION 5. That all ordinances of the City of Rockwall in conflict with the provisions of this ordinance be, and the same are hereby repealed to the extent of that conflict.

SECTION 6. Any person, firm, or corporation violating any of the provisions of this ordinance shall be deemed guilty of a misdemeanor and upon conviction shall be punished by a penalty of fine not to exceed the sum of *TWO THOUSAND DOLLARS (\$2,000.00)* for each offence and each and every day such offense shall continue shall be deemed to constitute a separate offense.

SECTION 7. If any section or provision of this ordinance or the application of that section or provision to any person, firm, corporation, situation or circumstance is for any reason judged invalid, the adjudication shall not affect any other section or provision of this ordinance or the application of any other section or provision to any other person, firm, corporation, situation or circumstance, and the City Council declares that it would have adopted the valid portions and applications of the ordinance without the invalid parts and to this end the provisions of this ordinance shall remain in full force and effect.

SECTION 8. That this ordinance shall take effect immediately from and after its passage.

PASSED AND APPROVED BY THE CITY COUNCIL OF THE CITY OF ROCKWALL, TEXAS, THIS THE 3rd DAY OF MARCH, 2025.

Trace Johannesen, Mayor

ATTEST:
Kristy Teague, City Secretary

APPROVED AS TO FORM:

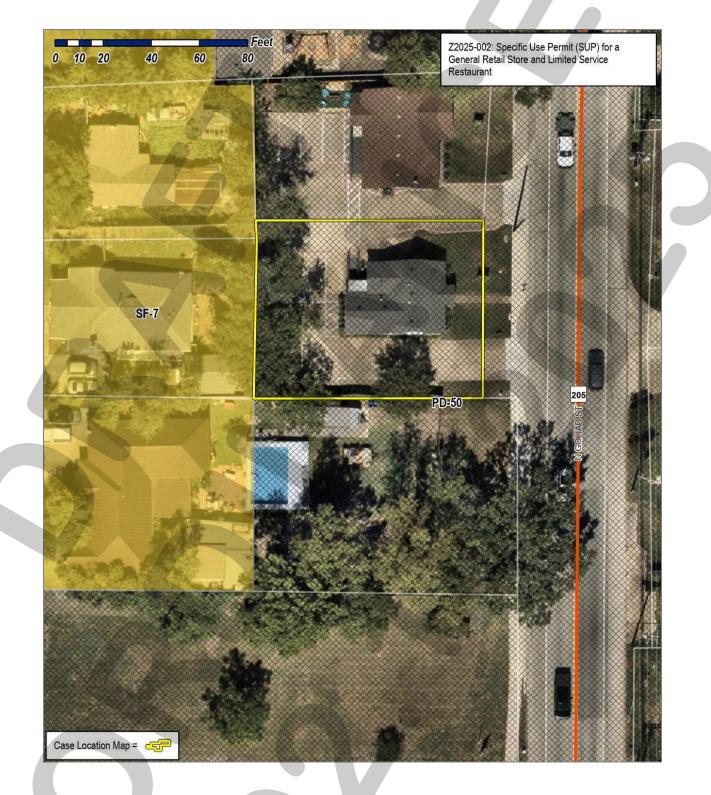
Frank J. Garza, City Attorney

1st Reading: <u>February 18, 2025</u>
 2nd Reading: <u>March 3, 2025</u>

Z2025-002: SUP for 907 N. Goliad Street Ordinance No. 25-XX; SUP # S-3XX Page | 3

Exhibit 'A' Location Map

<u>Legal Description</u>: Lot 1, Block 1, Henry Addition <u>Address</u>: 907 N. Goliad Street



Z2025-002: SUP for 907 N. Goliad Street Ordinance No. 25-XX; SUP # S-3XX

Page | 4





CITY OF ROCKWALL CITY COUNCIL CASE MEMO

PLANNING AND ZONING DEPARTMENT 385 S. GOLIAD STREET • ROCKWALL, TX 75087 PHONE: (972) 771-7745 • EMAIL: PLANNING@ROCKWALL.COM

TO:	Mayor and City Council
DATE:	February 18, 2025
APPLICANT:	Trenton Austin; GT Plumbing Services, LLC
CASE NUMBER:	Z2025-003; Amendment to Planned Development District 46 (PD-46)

SUMMARY

Hold a public hearing to discuss and consider a request by Trenton Austin of GT Plumbing Services, LLC on behalf Tim Connolly of Connolly Squared, LLC for the approval of a *Zoning Change* to amend Planned Development District 46 (PD-46) [*Ordinance No. 21-32*] being a 47.37-acre tract of land situated within the J. A. Ramsey Survey, Abstract No. 186, City of Rockwall, Rockwall County, Texas, zoned Planned Development District 46 (PD-46) for Commercial (C) District land uses, situated within the SH-276 Overlay (SH-276 OV) District, generally located at the northeast corner of Corporate Crossing and SH-276, and take any action necessary.

BACKGROUND

The subject property was annexed -- along with the rest of the land area that makes up Planned Development District 46 (PD-46) -- by the City Council on July 21, 1997 by Ordinance No. 97-14 [Case No. A1997-001]. At the time of annexation, the subject property and the remainder of Planned Development District 46 (PD-46) were zoned Agricultural (AG) District; however, many of the land uses that exist today were already established uses at the time of annexation. Based on this, the City Council approved Ordinance No. 99-05 on March 1, 1999. This ordinance changed the zoning of the area from an Agricultural (AG) District to Planning Development District 46 (PD-46). Under this Planned Development District all of the properties were given a base zoning of Commercial (C) District, but were also granted the ability to continue the current land use on each of the properties (*i.e. the zoning ordinance made the legally non-conforming land uses by-right land uses for each of the properties*). For the subject property, this allowed Pawn Shop land use as a by-right land use. On August 2, 2021, the City Council approved an amendment to Planned Development District 46 [Case No. Z2021-024] to allow the Warehouse/Distribution Center land use by right on Tract 12 through the adoption of Ordinance No. 21-32. According to the Rockwall County Appraisal District (RCAD) currently situated on the subject property is an 8,262 SF commercial building that was previously used by a Dance Studio (*i.e. Royalty Dance Studio*).

<u>PURPOSE</u>

The applicant -- *Trenton Austin of GT Plumbing Services, LLC* -- is requesting to amend Planned Development District 46 (PD-46) [*Ordinance No. 21-32*] to allow *Outside Storage* in conjunction with the *Building Maintenance, Service, and Sales* land use on the subject property at 2305 SH-276.

ADJACENT LAND USES AND ACCESS

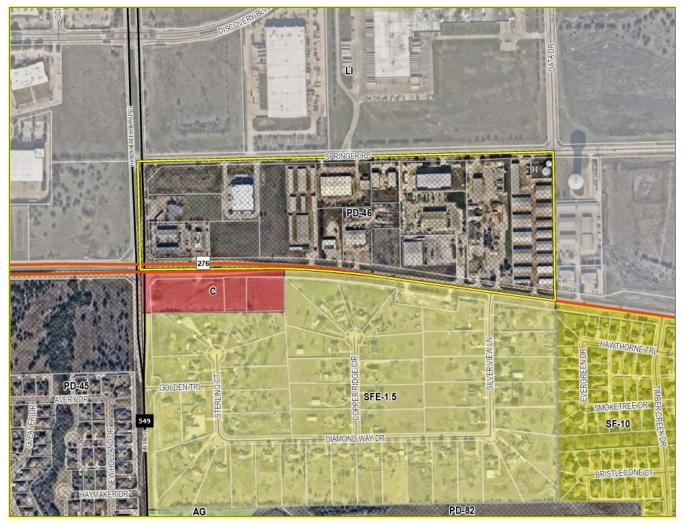
The subject property is located at 2305 SH-276. The land uses adjacent to the subject property are as follows:

North: Directly north of the subject property is a 2.50-acre tract of land (*i.e. Tract 2-3, Abstract 186, of the J.A. Ramsey Survey*), which has two (2) commercial buildings situated on it (*i.e. a 23,400 SF building and a 7,948 SF building*). This property is zoned Planned Development District 46 (PD-46) for Commercial (C) District land uses. Beyond this tract of land is Springer Road, which is identified as a M4U (*i.e. major collector, four [4] lane, undivided roadway*) on the City's Master Thoroughfare Plan contained in the OURHometown Vision 2040 Comprehensive Plan. Beyond this is a 38.932-acre parcel of land (*i.e. Lot 2, Block B, Rockwall Technology Park, Phase III Addition*), which has a

~278,270 SF food manufacturing facility (*i.e. Bimbo Bakery*) situated on it. This property is zoned Light Industrial (LI) District.

- <u>South</u>: Directly south of the subject property is SH-276, which is identified as a P6D (*i.e. Principal Arterial, six [6] lane, divided roadway*) on the City's Master Thoroughfare Plan contained in the OURHometown Vision 2040 Comprehensive Plan. Beyond this is the Sterling Farms Subdivision, which consists of 48 single-family residential lots that were established in 1997. This subdivision is zoned Single-Family Estate 1.5 (SFE-1.5) District.
- <u>East</u>: Directly east of the subject property is a 2.02-acre tract of land (*i.e. Lot 1, Block A, Yetts Addition*), which is currently occupied by a *New or Used Boat and Trailer Dealership* (*i.e. Rockwall Marine*). Beyond this is a 1.002-acre parcel of land (*i.e. Lot 3, Block A, Sharp Addition*), which is currently vacant. Beyond this is a 1.964-acre parcel of land (*i.e. Lot 1, Block A, Sharp Addition*), which is currently occupied by a *Warehouse Distribution Center* (*i.e. VAC Parts Warehouse*). All three (3) of these properties are zoned Planned Development District 46 (PD-46) for Commercial (C) District land uses.
- <u>West</u>: Directly west of the subject property is a 5.00-acre parcel of land (*i.e. Tract 2-6, Abstract 186, of the J.A. Ramsey Survey*), which is currently occupied with 12 *Mini-Warehouse* buildings and one (1) *office building (i.e. The Storage Locker*). Beyond this is a 1.836-acre tract of land (*i.e. Tract 2-11, Abstract No. 186, of the J.A. Ramsey Survey*), which is currently vacant. West of this is a 1.9811-acre parcel of land (*i.e. Lot 2, Block A, Subway-Gateway-Health Food Store*), that is currently occupied by a *Restaurant with Drive-Through* and a *Retail Store with Gasoline Sales*. All of these properties are zoned Planned Development District 46 (PD-46) for Commercial (C) District land uses.

<u>MAP 1</u>: LOCATION MAP YELLOW: SUBJECT PROPERTY



CHARACTERISTICS OF THE REQUEST

The applicant has submitted a concept plan depicting the proposed *Building Maintenance, Service, and Sales* facility, a future building, and the location of the proposed outside storage areas for the trucks and equipment. The applicant also provided a letter outlining their proposed operations and requesting the amendment to Planned Development District 46 (PD-46).

CONFORMANCE TO THE CITY'S CODES AND STAFF ANALYSIS

According to *Ordinance No. 21-32*, the Planned Development District allows any land uses permitted within the Commercial (C) District and a *Pawn Shop* by-right. The applicant's request would change this section to add *Building Maintenance, Service and Sales* with *Outside Storage* as a permitted land use only in Tract 7 (*i.e. 2305 SH-276*) of this Planned Development District.

According to the applicant's letter and concept plan, the intent of the request is to allow a commercial plumbing company with outside storage that will consist of overnight service truck parking, heavy equipment (*i.e. track machinery*), Conex boxes, and trailers. The applicant has also provided a concept plan showing how the *Building Maintenance, Service, and Sales with Outside Storage* would be situated on this property, the proposed future expansions, and where the outside storage will be located. Staff has added five (5) conditional land use standards to the included *Building Maintenance, Service and Sales with Outside Storage* land use on Tract 7, including: [1] all outside storage shall comply with the concept plan, [2] heavy equipment (*i.e. track machinery*) shall be permitted to be store on gravel; however, the storage of trucks, trailers, Conex boxes, or any other outside storage shall be on a concrete surface, [3] all outside storage shall be situated behind the building and not be visible from SH-276, [4] the outside storage areas shall be reviewed for visibility by the Planning and Zoning Commission at the time of site plan *(additional landscape screening may be required by the Planning and Zoning Commission and/or staff at the time of site plan approval*), and [5] all unpermitted improvements shall be removed from the property prior to site plan approval. In addition, the applicant has offered to remove the *Pawn Shop* land use, as a *by-right* land use as a compensatory measure for allowing the proposed *Building Maintenance, Service, and Sales with Outside Storage* land use. This means that should a *Pawn Shop* be established on this property in the future, it would require a Specific Use Permit (SUP) in conformance with the requirements of Article 04, *Permissible Uses*, of the Unified Development Code (UDC).

According to Article 13, *Definitions*, of the Unified Development Code (UDC) the definition of the *Building Maintenance, Service,* and Sales land use is "(a) facility or area for contracting services such as building repair and maintenance; the installation of plumbing, electrical, air conditioning, and heating equipment; janitorial services; and exterminating services. The retail sale of supplies is permitted as an accessory use." The underlying zoning for Planned Development District 46 (PD-46) is Commercial (C) District. Within the Commercial (C) District the *Building Maintenance, Service, and Sales with Outside Storage* land use is not permitted; however, many of the uses within Planned Development District 46 (PD-46) are legally non-conforming and include outside storage as part of the use. Based on this, the incorporation of the *Building Maintenance, Service, and Sales with Outside Storage* land use does <u>not</u> appear to negatively impact the adjacent properties. With that being said, this is a request for a zoning change, which is a discretionary decision for the City Council pending a recommendation from the Planning and Zoning Commission.

CONFORMANCE WITH OURHOMETOWN VISION 2040 COMPREHENSIVE PLAN

According to the *Land Use Plan* contained in the OURHometown Vision 2040 Comprehensive Plan, the subject property is located within the <u>Technology District</u> and is designated for <u>Commercial/Retail</u> land uses on the Future Land Use Plan. Since the applicant's request does not change the land use designation on the Future Land Use Plan, this request would not change the properties conformity with regards to the land use plan contained in the OURHometown Vision 2040 Comprehensive Plan; however, the land use not being permitted within the Commercial (C) District would increase the non-conformity of the Planned Development District with regard to the goals and policies contained in the OURHometown Vision 2040 Comprehensive Plan. Based on this the proposed zoning change is considered to be a discretionary decision for the City Council pending a recommendation from the Planning and Zoning Commission.

NOTIFICATIONS

Since this is an amendment to an existing Planned Development District ordinance, it required staff to notify all property owners within the Planned Development District and within 500-feet of the Planned Development District's boundaries concerning the zoning change. As a result, on January 22, 2025, staff mailed 78 notices to property owners and occupants in or within 500-

feet of the Planned Development District 46 (PD-46). Staff also sent a notice to the Lofland Farms and Timber Creek Homeowner's Associations (HOAs), which are the only HOA's or Neighborhood Organizations within 1,500-feet of the subject property participating in the Neighborhood Notification Program. Additionally, staff posted a sign on the subject property, and advertised the public hearings in the Rockwall Herald Banner as required by the Unified Development Code (UDC). At the time this report was drafted, staff had received one (1) notice and two (2) letters in favor of the applicant's request.

CONDITIONS OF APPROVAL

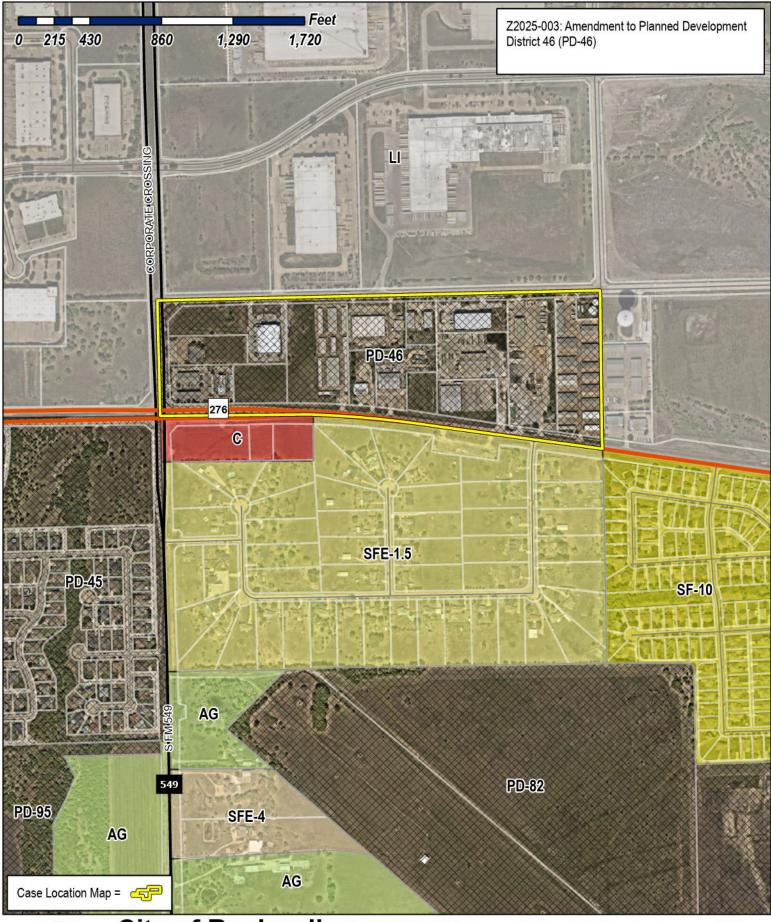
If the City Council chooses to approve the applicant's request to amend Planned Development District 46 (PD-46) to allow *Building Maintenance, Service and Sales* with *Outside Storage* on the subject property as indicated in the draft ordinance, then staff would propose the following conditions of approval:

- (1) The applicant shall be responsible for maintaining compliance with the concept plan and development standards contained in the Planned Development District ordinance.
- (2) Any construction resulting from the approval of this zoning change shall conform to the requirements set forth by the Unified Development Code (UDC), the International Building Code (IBC), the Rockwall Municipal Code of Ordinances, city adopted engineering and fire codes and with all other applicable regulatory requirements administered and/or enforced by the state and federal government.

PLANNING AND ZONING COMMISSION

On February 11, 2025, the Planning and Zoning Commission approved a motion to recommend approval of the amendment to Planned Development District 46 (PD-46) by a vote of 7-0.

	DEVELOPMENT APPLICATION City of Rockwall Planning and Zoning Department 385 S. Goliad Street Rockwall, Texas 75087		STAFF USE ONLY PLANNING & ZONING CASE NO. <u>NOTE:</u> THE APPLICATION IS NOT CONSIDERED ACCEPTED BY THE CITY UNTIL THE PLANNING DIRECTOR AND CITY ENGINEER HAVE SIGNED BELOW. DIRECTOR OF PLANNING: CITY ENGINEER:					
	APPROPRIATE BOX BELOW TO	INDICATE THE TYPE OF				ONLY ONE BO	X]:	
PLATTING APPLICATION FEES: MASTER PLAT (\$100.00 + \$15.00 ACRE) 1 PRELIMINARY PLAT (\$200.00 + \$15.00 ACRE) 1 FINAL PLAT (\$300.00 + \$20.00 ACRE) 1 REPLAT (\$300.00 + \$20.00 ACRE) 1 AMENDING OR MINOR PLAT (\$150.00) PLAT REINSTATEMENT REQUEST (\$100.00)				ZONING APPLICATION FEES: ✓ ZONING CHANGE (\$200.00 + \$15.00 ACRE) 1 □ SPECIFIC USE PERMIT (\$200.00 + \$15.00 ACRE) 18.2 □ PD DEVELOPMENT PLANS (\$200.00 + \$15.00 ACRE) 1 OTHER APPLICATION FEES: □ TREE REMOVAL (\$75.00) □ VARIANCE REQUEST/SPECIAL EXCEPTIONS (\$100.00) 2				
SITE PLAN APPLICATION FEES: SITE PLAN (\$250.00 + \$20.00 ACRE) 1 AMENDED SITE PLAN/ELEVATIONS/LANDSCAPING PLAN (\$100.00)			ONE (1) ACRE. EQUEST THAT					
PROPERTY INFO	RMATION [PLEASE PRINT]							
ADDRESS	2305 State Highway	276 Rockwall, T	X 75087					
SUBDIVISION	JA Ramsey Survey				LOT	2-8	BLOCK	186
GENERAL LOCATION	276 & 549/Corporat	e Xing						
ZONING, SITE PL	AN AND PLATTING INF	-	E PRINT]					
CURRENT ZONING	PD-46		CURRENT	USE				
PROPOSED ZONING	PD-46		PROPOSED	USE	Commerci	ial		
ACREAGE	1	LOTS [CURRENT]			LOT	IS [PROPOSED]	
REGARD TO ITS	<u>) PLATS</u> : BY CHECKING THIS BOX APPROVAL PROCESS, AND FAILUR DENIAL OF YOUR CASE.							
	ANT/AGENT INFORMAT	ION [PLEASE PRINT/CHI	ECK THE PRIMAR	YCON	TACT/ORIGINAL	SIGNATURES AR		
	Connolly Squared LLC				GT Plumbi			
CONTACT PERSON	Tim Connolly		CONTACT PER	SON	Trenton Au	istin		
ADDRESS	3635 Garrison Ave		ADDR	ESS	709B West	Rusk Ste 1	12	
CITY, STATE & ZIP	Port Saint Joe Florida	32456	CITY, STATE 8	ZIP	Rockwall,	TX 75087		
PHONE	214-882-3982		PH	ONE	972-922-52	267		
E-MAIL	tim@connollysquared.	com	E-N	AIL	taustin@gt	plumbingse	ervices.com	n
BEFORE ME, THE UNDER	CATION [REQUIRED] RSIGNED AUTHORITY, ON THIS DA ION ON THIS APPLICATION TO BE					[OWNE	r] the undef	rsigned, who
"I HEREBY CERTIFY THAT \$	I AM THE OWNER FOR THE PURPOS TO COVER THE COS 20 20 BY SIGNING D WITHIN THIS APPLICATION TO 1 TION WITH THIS APPLICATION, IF SUC	E OF THIS APPLICATION; AL T OF THIS APPLICATION, HA THIS APPLICATION, I AGRE THE PUBLIC. THE CITY IS CH REPRODUCTION IS ASSO	L INFORMATION S S BEEN PAID TO TI E THAT THE CITY ALSO AUTHORIZE CIATED OR IN RES	UBMIT HE CIT OF RO ED ANI PONSI	TED HEREIN IS TR Y OF ROCKWALL C OCKWALL (I.E. "CIT D PERMITTED TO E TO A REQUEST F	UE AND CORRECT ON THIS THE Y") IS AUTHORIZE REPRODUCE OR RUBLICINGO	TIMINO ITHE APPL T. M. SMIT O AND PERMIT COPYRELIE RMATION."	LICATION FEE OF DAY OF TED TO PROVIDE D INFORMATION
	AND SEAL OF OFFICE ON THIS TH	DAY OF JA	nuary Mary	202	S	MY C	COMMISSION RES 5-26-202	8
		netm ?	Smidh	EET •	199409035		DN NUMBER	1025 1028





City of Rockwall Planning & Zoning Department 385 S. Goliad Street Rockwall, Texas 75087 (P): (972) 771-7745 (W): www.rockwall.com

The City of Rockwall GIS maps are continually under development and therefore subject to change without notice. While we endeavor to provide timely and accurate information, we make no guarantees. The City of Rockwall makes no warranty, express or implied, including warranties of merchantability and fitness for a particular purpose. Use of the information is the sole responsibility of the user.



City of Rockwall Planning & Zoning Department 385 S. Goliad Street

Rockwall, Texas 75087

(W): www.rockwall.com

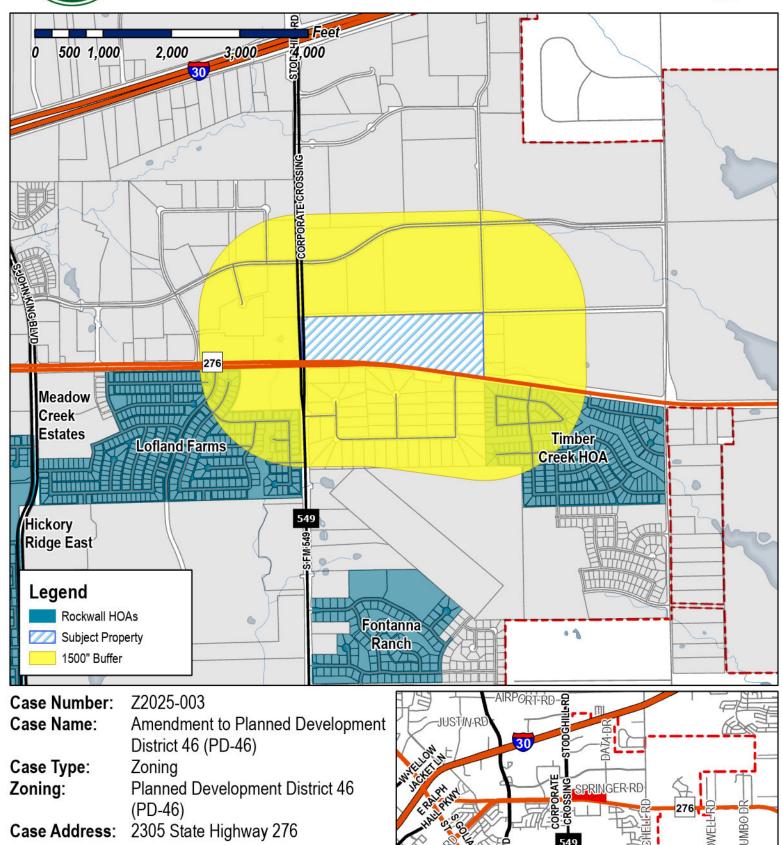
(P): (972) 771-7745

The City of Rockwall GIS maps are continually under development and therefore subject to change without notice. While we endeavor to provide timely and accurate information, we make no guarantees. The City of Rockwall makes no warranty, express or implied, including warranties of merchantability and fitness for a particular purpose. Use of the information is the sole responsibility of the user.



BRAHMA D

Page 51 of 76



MIMS

Hr

Date Saved: 1/17/2025

For Questions on this Case Call (972) 771-7745

Ross, Bethany

From:	Zavala, Melanie
Sent:	Wednesday, January 22, 2025 1:27 PM
Cc:	Miller, Ryan; Lee, Henry; Ross, Bethany; Guevara, Angelica
Subject:	Neighborhood Notification Program [Z2025-003]
Attachments:	Public Notice (01.17.2025).pdf; HOA Map (01.21.2025).pdf
Follow Up Flag:	Follow up
Flag Status:	Completed

HOA/Neighborhood Association Representative:

Per your participation in the <u>Neighborhood Notification Program</u>, you are receiving this notice to inform your organization that a zoning case has been filed with the City of Rockwall that is located within 1,500-feet of the boundaries of your neighborhood. As the contact listed for your organization, you are encouraged to share this information with the residents of your subdivision. Please find the attached map detailing the property requesting to be rezoned in relation to your subdivision boundaries. Additionally, below is the summary of the zoning case that will be published in the Rockwall Herald Banner on <u>Friday, January 24, 2025</u>. The Planning and Zoning Commission will hold a public hearing on <u>Tuesday, February 11, 2025 at 6:00 PM</u>, and the City Council will hold a public hearing on <u>Tuesday, February 11, 2025 at 6:00 PM</u>, and the City Hall, 385 S. Goliad, Rockwall, TX 75087.

All interested parties are encouraged to submit public comments via email to <u>Planning@rockwall.com</u> at least 30 minutes in advance of the meeting. Please include your name, address, and the case number your comments are referring to. These comments will be read into the record during each of the public hearings. Additional information on all current development cases can be found on the City's website: <u>https://sites.google.com/site/rockwallplanning/development/development-cases.</u>

Z2025-003: Amendment to Planned Development District 46 (PD-46)

Hold a public hearing to discuss and consider a request by Trenton Austin of GT Plumbing Services, LLC on behalf Tim Connolly of Connolly Squared, LLC for the approval of a *Zoning Change* to amend Planned Development District 46 (PD-46) [*Ordinance No. 21-32*] being a 47.37-acre tract of land situated within the J. A. Ramsey Survey, Abstract No. 186, City of Rockwall, Rockwall County, Texas, zoned Planned Development District 46 (PD-46) for Commercial (C) District land uses, situated within the SH-276 Overlay (SH-276 OV) District, generally located at the northeast corner of Corporate Crossing and SH-276, and take any action necessary.

Thank you,

Melanie Zavala

Planning & Zoning Coordinator | Planning Dept.| City of Rockwall 385 S. Goliad Street | Rockwall, TX 75087 <u>Planning & Zoning Rockwall</u> 972-771-7745 Ext. 6568 City of Rockwall

Planning & Zoning Department 385 S. Goliad Street Rockwall, Texas 75087 (P): (972) 771-7745 (W): www.rockwall.com The City of Rockwall GIS maps are continually under development and therefore subject to change without notice. While we endeavor to provide timely and accurate information, we make no guarantees. The City of Rockwall makes no warranty, express or implied, including warranties of merchantability and fitness for a particular purpose. Use of the information is the sole responsibility of the user.

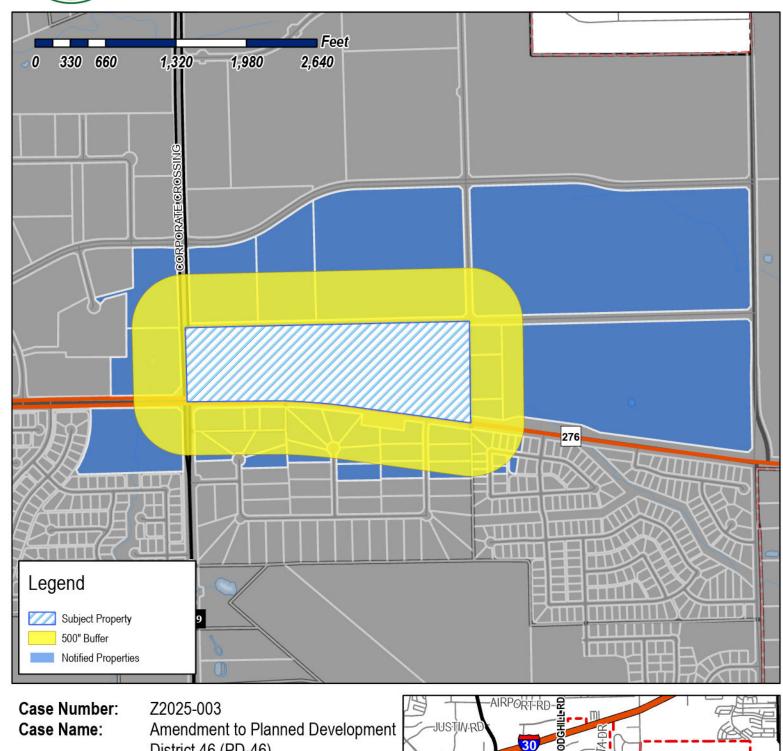
JEN SPRINGER RD

ABO

BRAHMA DR

Page 53 of 76





Case Type:District 46 (PD-46)Zoning

Zoning:Planned Development District 46
(PD-46)Case Address:2305 State Highway 276

Date Saved: 1/17/2025

For Questions on this Case Call: (972) 771-7745

EXETER 2975 DISCOVERY, LP 100 W MATSONFORD RD STE 5-250 WAYNE, PA 19087

DFW DISTRIBUTOR PETROLEUM INC 1111 N BELTLINE RD STE #100 GARLAND, TX 75040

> RAMIREZ JUAN 1858 SILVER VIEW LN ROCKWALL, TX 75032

ARCHER RANDY G & YOWAREE 1900 COPPER RIDGE CIR ROCKWALL, TX 75032

VANZANDT CINTHYA MARISOL 1910 COPPER RIDGE CR ROCKWALL, TX 75032

GARZA CESAR AND ANA MARIE 1913 STERLING CT ROCKWALL, TX 75032

> SANCHEZ JOSE L 1918 STERLING CT ROCKWALL, TX 75032

PRADO JESSE E & CYNTHIA G 1930 EVERGREEN DRIVE ROCKWALL, TX 75032

DIAZ JORGE L & LINDA A 1935 COPPER RIDGE CIR ROCKWALL, TX 75032

RESIDENT 1936 EVERGREEN DR ROCKWALL, TX 75032 HUDACK STEVE V AND AILEEN J 1090 VINTAGE COURT VACAVILLE, CA 95688

RESIDENT 1275 CORPORATE CROSSING ROCKWALL, TX 75032

JOHNSON DAVID A AND PHYLLIS D 1890 COPPER RIDGE CIR ROCKWALL, TX 75032

LITTLE CHRISTOPHER MATTHEW 1905 COPPER RIDGE CIR ROCKWALL, TX 75032

> BALLOUT 7 LLC 1910 OAK POINT DRIVE ALLEN, TX 75013

WILLESS WAYNE & PRISCILLA K 1915 COPPER RIDGE CIR ROCKWALL, TX 75032

> MEJIA BLAS & LUISA 1921 STERLING CT ROCKWALL, TX 75032

> REYNOLDS RENA 1930 SILVERVIEW LN ROCKWALL, TX 75032

LOZANO OSCAR & DIANA 1935 EVERGREEN DR ROCKWALL, TX 75032

SCHMIESING ALBERT W & BERTHA N 1942 EVERGREEN DRIVE ROCKWALL, TX 75032 DFW DISTRIBUTOR, PETROLEUM INC. 1111 N BELTLINE RD STE #100 GARLAND, TX 75040

ABLES NORRIS BRADLEY 1855 SILVER VIEW LN ROCKWALL, TX 75032

DE RUSSE MARIA NICOLE AND REUBEN DANIEL 1895 COPPER RIDGE CIR ROCKWALL, TX 75032

> MINOR MORRIS & NORA A 1908 STERLING CT ROCKWALL, TX 75032

SCOTT SUSAN 1910 SILVER VIEW LN ROCKWALL, TX 75032

BRYANT DAWN 1915 SILVER VIEW LN ROCKWALL, TX 75032

BARENOS CYNTHIA 1924 EVERGREEN DR ROCKWALL, TX 75032

RESIDENT 1935 COPPER RIDGE CIR ROCKWALL, TX 75032

QUINTON JAMES D 1935 SILVER VIEW LN ROCKWALL, TX 75032

WELCH KEITH F & DEBORAH A 1943 EVERGREEN DR ROCKWALL, TX 75032 NBN COMMERCIAL GROUP LLC 2040 N BELT LINE RD STE 400 MESQUITE, TX 75150

> RESIDENT 2245 HWY276 ROCKWALL, TX 75032

TOMMY'S MOBILE BOAT & MOTOR SERVICE, INC 2315 STATE HIGHWAY 276 ROCKWALL, TX 75032

> RESIDENT 2582 HWY276 RD

ROCKWALL, TX 75032

SHARP RICK 2740 STATE HWY 276 SUITE 100 ROCKWALL, TX 75032

5 SHARP REAL ESTATE LLC 3021 RIDGE RD #160 ROCKWALL, TX 75032

RESIDENT 3225 SPRINGER LN ROCKWALL, TX 75032

RESIDENT 3465 SPRINGER RD ROCKWALL, TX 75032

RESIDENT 3490 HAWTHORNE TR ROCKWALL, TX 75032

RESIDENT 3602 HAWTHORNE TR ROCKWALL, TX 75032 RESIDENT 2205 HWY 276 ROCKWALL, TX 75032

RESIDENT 2301 HWY276 ROCKWALL, TX 75032

VALENZUELA MOISES BENEDICTO AND MARIA ANTONIETA 2445 DORRINGTON DR DALLAS, TX 75228

> RESIDENT 2640 HWY276 ROCKWALL, TX 75032

RESIDENT 2754 HWY276 ROCKWALL, TX 75032

RESIDENT 3055 DISCOVERY BLVD ROCKWALL, TX 75032

XCELON DEVELOPEMENT LLC 3225 MCLEOD DR SUITE 100 LAS VEGAS, NV 89121

> RESIDENT 3475 SPRINGER RD ROCKWALL, TX 75032

URBINA MARIPAZ 3496 HAWTHORNE TRL ROCKWALL, TX 75032

RESIDENT 3605 HAWTHORNE TR ROCKWALL, TX 75032 RESIDENT 2210 STATE HWY 276 ROCKWALL, TX 75032

CONNOLLY SQUARED LLC 2305 STATE HIGHWAY 276 ROCKWALL, TX 75032

VACPARTS WAREHOUSE COM LLC 2578 STATE HWY 276 ROCKWALL, TX 75032

> RESIDENT 2690 HWY276 ROCKWALL, TX 75032

RESIDENT 2975 DISCOVERY BLVD ROCKWALL, TX 75032

PRBS PROPERTIES LLC 3216 HUNTER LANE PLANO, TX 75093

VILLALPANDO URIEL AND DIANNE 3414 BERMUDA DRIVE ROWLETT, TX 75088

SKIPPER JOSEPH AND STEPHANIE BREANNE SKIPPER 3484 HAWTHORNE TRAIL ROCKWALL, TX 75032

CPIV-354 RANCH TRAIL LLC 354/356 RANCH TRL ROCKWALL, TX 75032

RESIDENT 3608 HAWTHORNE TR ROCKWALL, TX 75032 CITY OF ROCKWALL 385 S GOLIAD ST ROCKWALL, TX 75087

KELLER JACQUELYN 8522 GARLAND RD DALLAS, TX 75218

AGREE LIMITED PARTNERSHIP SUNBELT RENTALS, INC. STORE# 272 ATTN; PROPERTY TAX DEPT. 2341 DEERFIELD DR. FORT MILLS, SC 29715

> ALMO INVESTMENT II LTD PO BOX 2599 WAXAHACHIE, TX 75168

COLIN-G PROPERTIES INC PO BOX 847 ROCKWALL, TX 75087

ROCKWALL ECONOMIC DEVELOPMENT PO BOX 968 ROCKWALL, TX 75087 ROCKWALL ECONOMIC DEVELOPMENT PO BOX 968 ROCKWALL, TX 75087

ROCKWALL ECONOMIC DEVELOPMENT

PO BOX 968

ROCKWALL, TX 75087

PO BOX 968 ROCKWALL, TX 75087

ROCKWALL ECONOMIC DEVELOPMENT

ZHANG WEIGANG & SONGYAN WU 854 LILY AVE AG CUPERTINO, CA 95014

BLACKLAND WATER CORP ATTN ADA JO PHILLIPS PO BOX 215 FATE, TX 75132

MAK SPOT REAL ESTATE LLC

PO BOX 496585

GARLAND, TX 75049

DIXON TERRY STERLING III

515 MILLBROOK BLVD

SAN MARCOS, TX 78666

PRISM LEASING LTD A TEXAS LIMITED PTNRSHP 625 SUNSET HILL DR ROCKWALL, TX 75087

ALLEN FOODS INC C/O RYAN LLC AGENT FOR BIMBO BAKERIES USA 13155 NOEL RD #100 LB73 DALLAS, TX 75240

LATTIMORE MATERIALS COMPANY LP PO BOX 2469 ADDISON, TX 75001

> LYNSTAR LLC PO BOX 847 ROCKWALL, TX 75087

ROCKWALL ECONOMIC DEVELOPMENT PO BOX 968

ROCKWALL, TX 75087

PUBLIC NOTICE

Property Owner and/or Resident of the City of Rockwall:

You are hereby notified that the City of Rockwall Planning and Zoning Commission and City Council will consider the following application:

Z2025-003: Zoning Change to Amend Planned Development District 46 (PD-46)

Hold a public hearing to discuss and consider a request by Trenton Austin of GT Plumbing Services, LLC on behalf Tim Connolly of Connolly Squared, LLC for the approval of a *Zoning Change* to amend Planned Development District 46 (PD-46) [*Ordinance No. 21-32*] being a 47.37-acre tract of land situated within the J. A. Ramsey Survey, Abstract No. 186, City of Rockwall, Rockwall County, Texas, zoned Planned Development District 46 (PD-46) for Commercial (C) District land uses, situated within the SH-276 Overlay (SH-276 OV) District, generally located at the northeast corner of Corporate Crossing and SH-276, and take any action necessary.

For the purpose of considering the effects of such a request, the Planning and Zoning Commission will hold a public hearing on <u>Tuesday, February 11, 2025 at 6:00</u> <u>PM</u>, and the City Council will hold a public hearing on <u>Tuesday, February 18, 2025 at 6:00</u> <u>PM</u>. These hearings will be held in the City Council Chambers at City Hall, 385 S. Goliad Street.

As an interested property owner, you are invited to attend these meetings. If you prefer to express your thoughts in writing please return the form to:

Bethany Ross Rockwall Planning and Zoning Dept. 385 S. Goliad Street Rockwall, TX 75087

You may also email your comments to the Planning Department at planning@rockwall.com. If you choose to email the Planning Department please include your name and address for identification purposes.

Your comments must be received by Tuesday, February 18, 2025 at 4:00 PM to ensure they are included in the information provided to the City Council.

Sincerely,

Ryan Miller, AICP

Director of Planning & Zoning





MORE INFORMATION ON THIS CASE CAN BE FOUND AT: https://sites.google.com/site/rockwallplanning/development/development-cases

PLEASE RETURN THE BELOW FORM

Case No. Z2025-003: Zoning Change to Amend Planned Development District 46 (PD-46)

Please place a check mark on the appropriate line below:

I am in favor of the request for the reasons listed below.

I am opposed to the request for the reasons listed below.

Name:

Address:

Tex. Loc. Gov. Code, Sec. 211.006 (d) If a proposed change to a regulation or boundary is protested in accordance with this subsection, the proposed change must receive, in order to take effect, the affirmative vote of at least three-fourths of all members of the governing body. The protest must be written and signed by the owners of at least 20 percent of either: (1) the area of the lots or land covered by the proposed change; or (2) the area of the lots or land immediately adjoining the area covered by the proposed change and extending 200 feet from that area.

PLEASE SEE LOCATION MAP OF SUBJECT PROPERTY ON THE BACK OF THIS NOTICE

Case No. Z2025-003: Zoning Change to Amend Planned Development District 46 (PD-46)

Please place a check mark on the appropriate line below:

I am in favor of the request for the reasons listed below.

I am opposed to the request for the reasons listed below.

IT U	won't AFFERT HOW MY BUSINESS OFERATES.	
131		
Name:	Towny YEtts Rockwan MARINE	
Address:	2315 Huy 276 Rockwar, TX 25032	

Tex. Loc. Gov. Code, Sec. 211.006 (d) If a proposed change to a regulation or boundary is protested in accordance with this subsection, the proposed change must receive, in order to take effect, the affirmative vote of at least three-fourths of all members of the governing body. The protest must be written and signed by the owners of at least 20 percent of either: (1) the area of the lots or land covered by the proposed change; or (2) the area of the lots or land immediately adjoining the area covered by the proposed change and extending 200 feet from that area.

PLEASE SEE LOCATION MAP OF SUBJECT PROPERTY ON THE BACK OF THIS NOTICE

CITY OF ROCKWALL • PLANNING AND ZONING DEPARTMENT • 385 S. GOLIAD STREET • ROCKWALL, TEXAS 75087 • P: (972) 771 -7745 • E: PLANNING@ROCKWALL.COM



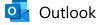
Attb2315 Hwy. 276 Rockwall, TX 75032 Phone: (972) 771-4442 FAX: (972) 771-5953 tommy@rockwallmarine.com

Dear Ryan Miller and Members of the Planning and Zoning Board,

We had the opportunity to meet with Mr. Trenton Austin and Greg Haynes with GT Plumbing about their interest in buying the building to our west at 2305 State Hwy 276 Rockwall, Tx 75032. As we walked the lot and they explained their vision and purpose of making this their headquarters to a rapidly growing businesses. They explained that the back lot would be used to stage and store equipment and supplies.

With this property being located near the Rockwall Technology Part and surrounding businesses having outside overnight storages and parking. We feel their vision for this location is more that appropriate. We are looking forward to them being our neighbors.

Haydon Frasier Service Manager Rockwall Marine 2315 State Hwy 276 Rockwall, Tx 75032



2305 State Highway 276

From	TSL
Date	Sat 1/11/2025 4:47 PM
То	'Trenton Austin'

City of Rockwall Planning and Zoning

Attn: Ryan Miller

Dear Sir:

I had the opportunity to visit with Mr. Trenton Austin of GT Plumbing Services. They are interested in buying the building located at 2305 State Hwy 276 Rockwall, Texas.

They will be adjacent to the Rockwall Technology Park and close to commercial/industrial business' on I30. We feel that this is an appropriate location for their business and we would welcome them as our neighbors.

Sincerely,

Roland Cobb The Storage Locker 2301 State Hwy 276 Rockwall, Texas 75032



Date: 1/17/2025

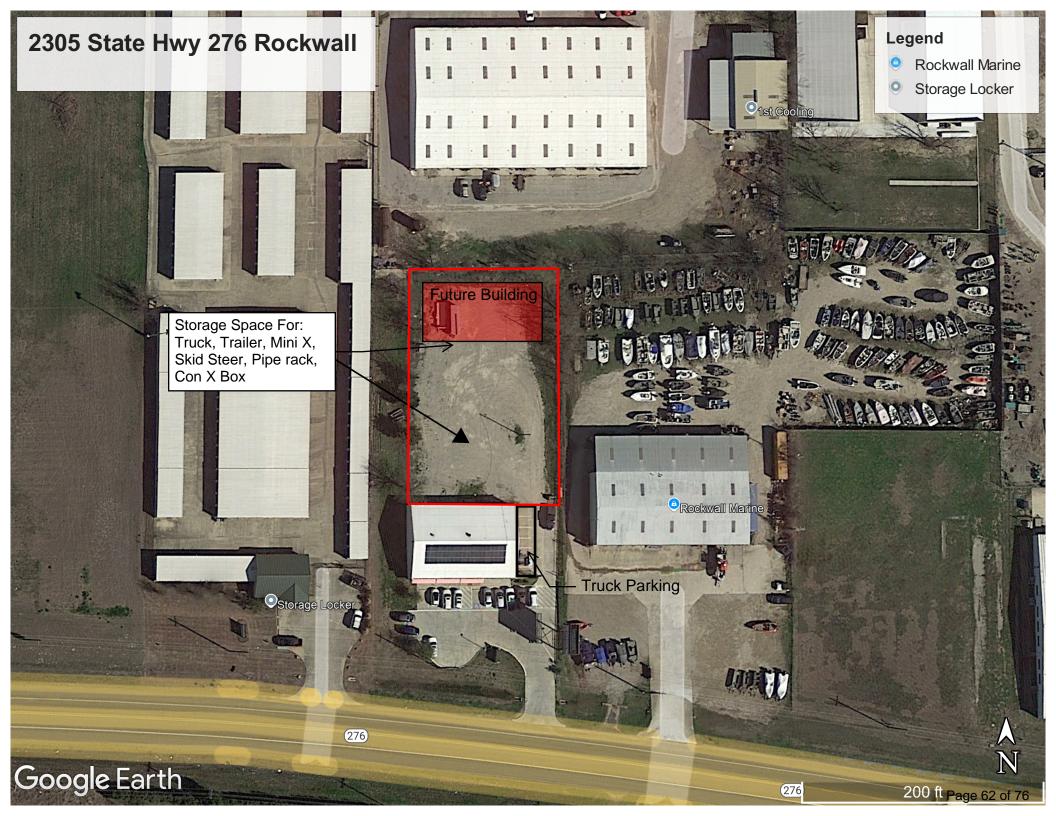
To Whom It May Concern:

I am writing to inform you that GT Plumbing Services LLC is in the process of purchasing the property located at 2305 State Hwy 276, Rockwall, TX 75087. We are seeking a variance from the current zoning PD-46 to allow us to store vehicles, materials, Conex boxes, track machinery, and trailers overnight on the property.

We believe that this variance would enable us to conform to the practices of neighboring properties and ensure the efficient operation of our business. We are committed to maintaining the aesthetic and functional standards of the area and will take all necessary measures to ensure that our activities do not negatively impact the community. We are long residents of the City of Rockwall, and our kids attend RISD schools.

Thank you for your time and attention to this matter. Sincerely,

Trenton Austin GT Plumbing Services LLC



CITY OF ROCKWALL

ORDINANCE NO. 21-32

AN ORDINANCE OF THE CITY COUNCIL OF THE CITY OF ROCKWALL. TEXAS AMENDING PLANNED DEVELOPMENT DISTRICT 46 (PD-46) [ORDINANCE NO. 99-05] AND THE UNIFIED DEVELOPMENT CODE [ORDINANCE NO. 20-02] OF THE CITY OF ROCKWALL, AS HERETOFORE AMENDED, FOR THE PURPOSE OF AMENDING PLANNED DEVELOPMENT DISTRICT 46 (PD-46), BEING A 47.37-ACRE TRACT OF LAND SITUATED WITHIN THE J. A. RAMSEY SURVEY, ABSTRACT NO. 186, CITY OF ROCKWALL, ROCKWALL COUNTY, TEXAS AND MORE FULLY DESCRIBED AND DEPICTED HEREIN BY EXHIBIT 'A' OF THIS ORDINANCE; PROVIDING FOR SPECIAL CONDITIONS; PROVIDING FOR A PENALTY OF A FINE NOT TO EXCEED THE SUM OF TWO (\$2,000.00) FOR EACH OFFENSE: THOUSAND DOLLARS PROVIDING FOR A SEVERABILITY CLAUSE; PROVIDING FOR A **REPEALER CLAUSE; PROVIDING FOR AN EFFECTIVE DATE.**

WHEREAS, the City has received a request from Greg Wallis of Mershawn Architects on behalf of Kris Sharp for the approval of an amendment Planned Development District 46 (PD-46) [*Ordinance No. 99-05*] for the purpose of allowing a *Warehouse* as a permitted land use on a 1.90-acre parcel of land identified as Lot 5, Block A, Sharp Addition being a portion of a larger 47.37-acre Planned Development District that is situated within the J. A. Ramsey Survey, Abstract No. 186, City of Rockwall, Rockwall County, Texas, identified as Planned Development District 46 (PD-46) [*Ordinance No. 99-05*], which is more fully described and depicted in *Exhibit 'A'* of this ordinance, and hereinafter shall be referred to as the *Subject Property* and incorporated by reference herein; and,

WHEREAS, the Planning and Zoning Commission of the City of Rockwall and the governing body of the City of Rockwall in compliance with the laws of the State of Texas and the ordinances of the City of Rockwall have given the requisite notices by publication and otherwise, and have held public hearings and afforded a full and fair hearing to all property owners generally and to all persons interested in and situated in the affected area, and in the vicinity thereof, and the governing body in the exercise of its legislative discretion, has concluded that Planned Development District 46 (PD-46) [*Ordinance No. 99-05*] and the Unified Development Code [*Ordinance No. 20-02*] should be amended as follows:

NOW, THEREFORE, BE IT ORDAINED BY THE CITY COUNCIL OF THE CITY OF ROCKWALL, TEXAS:

SECTION 1. That the approval of this ordinance shall supersede all requirements stipulated in *Ordinance No* 99-05;

SECTION 2. That the *Subject Property* shall be used only in the manner and for the purposes authorized by this Planned Development District Ordinance and the Unified Development Code [*Ordinance No. 20-02*] of the City of Rockwall as heretofore amended, as amended herein by granting this zoning change, and as maybe amended in the future;

SECTION 3. That development of the *Subject Property* shall generally be in accordance with the *Concept Plan*, described in *Exhibit 'B'* of this ordinance, attached hereto and incorporated herein by reference as *Exhibit 'B'*, which is deemed hereby to be a condition of approval of the amended zoning classification for the *Subject Property*;

SECTION 4. That development of the *Subject Property* shall generally be in accordance with the *PD Development Standards*, described in *Exhibit 'C'* of this ordinance, attached hereto and incorporated herein by reference as *Exhibit 'C'*, which is deemed hereby to be a condition of approval of the amended zoning classification for the *Subject Property*;

SECTION 5. That the official zoning map of the City of Rockwall, Texas be corrected to reflect the change in zoning described here in.

SECTION 6. That any person, firm, or corporation violating any of the provisions of this ordinance shall be deemed guilty of a misdemeanor and upon conviction shall be punished by a penalty of fine not to exceed the sum of two thousand dollars (\$2,000.00) for each offense and each and every day such offense shall continue shall be deemed to constitute a separate offense;

SECTION 7. That if any section, paragraph, or provision of this ordinance or the application of that section, paragraph, or provision to any person, firm, corporation or situation is for any reason judged invalid, the adjudication shall not affect any other section, paragraph, or provision of this ordinance or the application of any other section, paragraph or provision to any other person, firm, corporation or situation, nor shall adjudication affect any other section, paragraph, or provision of the Unified Development Code [Ordinance No. 04-38], and the City Council declares that it would have adopted the valid portions and applications of the ordinance without the invalid parts and to this end the provisions for this ordinance are declared to be severable;

SECTION 8. The standards in this ordinance shall control in the event of a conflict between this ordinance and any provision of the Unified Development Code [Ordinance No. 04-38] of any provision of the City Code, ordinance, resolution, rule, regulation, or procedure that provides a specific standard that is different from and inconsistent with this ordinance. References to zoning district regulations or other standards in the Unified Development Code [Ordinance No. 04-38] (including references to the Unified Development Code), and references to overlay districts, in this ordinance or any of the Exhibits hereto are those in effect on the date this ordinance was passed and approved by the City Council of the City of Rockwall, Texas;

SECTION 9. That this ordinance shall take effect immediately from and after its passage;

PASSED AND APPROVED BY THE CITY COUNCIL OF THE CITY OF ROCKWALL, TEXAS, THIS THE 2ND DAY OF AUGUST, 2021.

Kevin Fowler, Mayor

ATTEST:

Kristy Cole, City Secretary

APPROVED AS TO FORM:

Frank J. Garza, City Attorney

1st Reading: July 19, 2021 2nd Reading: August 2, 2021

SUNNIN IN LAL DE LAND KWA

EXHIBIT 'A':

Legal Description and Survey

BEING 47.37 acres of land situated in the Abstract 186, J.A. Ramsey Survey in the County of Rockwall, Texas and being more particularly described by metes and bounds as follows:

COMMENCING at a point in the south Right of Way of Discovery Blvd, at City Geodetic Control Monument #9. (NAD83 Texas State Plane GPS Coordinate: 2,607,463.893 E, 7,020,550.132 N feet) bearing South 73° 10' 43" East, a distance of 2,602.028 feet to the POINT OF BEGINNING;

BEGINNING at a point in the intersection of Springer Rd and Data Dr. (NAD83 Texas State Plane GPS Coordinate: 2,609,967.107 E, 7,019,844.125N feet);

THENCE South 00° 12' 17" West following the Eastern boundary line of Planned Development #46, a distance of 951.9 feet for a corner;

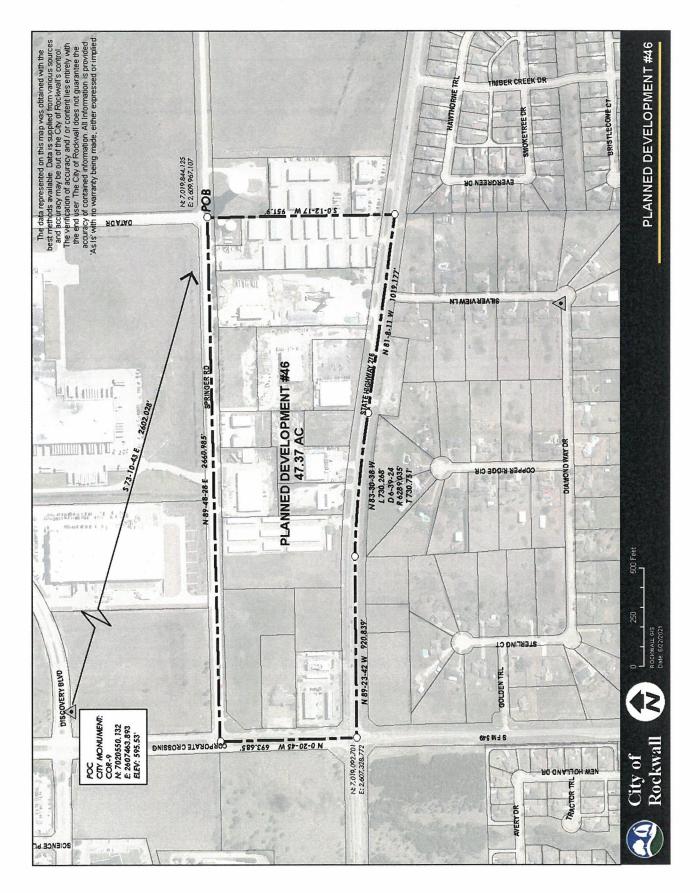
THENCE North 81° 8' 11" West, a distance of 1,019.177 feet to the beginning of a curve found in the centerline of State Highway 276, said being the beginning of a curve to the left having a tangent of 730.751 feet and a radius of 6,289.035 feet with a chord distance of 730.268 feet and a chord bearing of North 83 degrees 30 minutes 38 seconds West to a point;

THENCE North 89° 23' 42" West, a distance of 920.839 feet for a corner;

THENCE North 0° 20' 45" West, a distance of 693.685 feet for a corner;

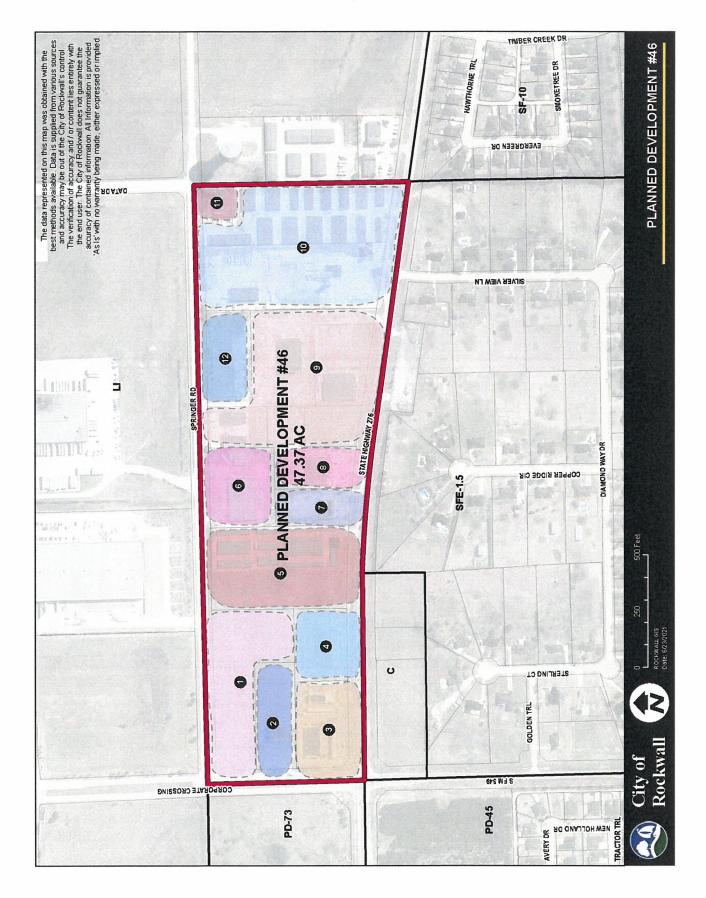
THENCE North 89° 48 28" East, a distance of 2,660.985 feet, to the *POINT OF BEGINNING AND CONTAINING* 47.37 acres of land (2,063,262.886 square feet) more or less.

EXHIBIT 'A': Legal Description and Survey



Z2020-024: Planned Development District 46 (PD-46) Page | 4 Ordinance No. 21-32; PD-46

EXHIBIT 'B': Concept Plan



Z2020-024: Planned Development District 46 (PD-46) Page | 5 Ordinance No. 21-32; PD-46

EXHIBIT 'C':

PD Development Standards

- (A) <u>Purpose</u>. The purpose of this amendment to Planned Development District 46 (PD-46) is to supersede Ordinance No. 99-05; however, this ordinance does not change the intent, restrictions, or land uses established in Ordinance No. 99-05 with the exception of adding the Warehouse land use to Tract 12 as depicted in Exhibit 'B' of this ordinance.
- (B) <u>Permitted Land Uses</u>. All properties within the boundaries of this Planned Development District as depicted in *Exhibit 'B'* of this ordinance shall be subject to the permitted land uses stipulated for properties in a Commercial (C) District as specified in Article 04, *Permissible Uses*, of the Unified Development Code (UDC) [Ordinance No. 20-02] of the City of Rockwall as heretofore amended, as amended herein by granting this zoning change, and as maybe amended in the future; however, the following land uses shall be permitted *by-right* on the corresponding tract:
 - (1) Tract 3 [Tract 2, Lot 02].
 - ☑ Minor Automotive Repair Garage
 - (2) Tract 5 [Tract 2, Lot 06].
 - ☑ Mini-Warehouse
 - (3) Tract 6 [Tract 2, Lot 03].
 - ☑ Heavy Construction/Trade Yard
 - (4) Tract 7 [Tract 2, Lot 08].
 - Pawn Shop
 - (5) Tract 8 [Tract 2, Lot 07].
 - ☑ New or Used Boat Dealership
 - (6) Tract 9 [A Portion of Tract 2, Lot 00].
 - ☑ Trucking Company
 - (7) Tract 10 [Tract 2, Lot 13].
 - ☑ Concrete Batch Plant
 - Mini-Warehouse
 - (8) Tract 12 [A Portion of Tract 2, Lot 00].
 - ☑ Warehouse
- (C) <u>Dimensional Requirements</u>. All properties within the boundaries of this Planned Development District as depicted in *Exhibit 'B'* of this ordinance shall be subject to the dimensional requirements stipulated for properties in a Commercial (C) District as specified in Article 05, *District Development Standards*, of the Unified Development Code (UDC) [Ordinance No. 20-02] of the City of Rockwall as heretofore amended, as amended herein by granting this zoning change, and as maybe amended in the future.
- (D) <u>Legal Non-Conforming Status</u>. All properties within the boundaries of this Planned Development District as depicted in *Exhibit 'B'* of this ordinance shall be allowed to maintain the same exterior building materials that are currently utilized on the existing building for any new buildings that are built; however, if an existing or new building is expanded to an amount that equals 50% of the appraised tax value of that building, the building shall be required to adhere to the requirements of the Commercial (C) District

EXHIBIT 'C':

PD Development Standards

as stipulated in Article 05, *District Development Standards*, of the Unified Development Code (UDC) [*Ordinance No. 20-02*] of the City of Rockwall as heretofore amended, as amended herein by granting this zoning change, and as maybe amended in the future.

CITY OF ROCKWALL

ORDINANCE NO. 25-XX

AN ORDINANCE OF THE CITY COUNCIL OF THE CITY OF ROCKWALL. TEXAS AMENDING PLANNED DEVELOPMENT DISTRICT 46 (PD-46) [ORDINANCE NO. 21-32] AND THE UNIFIED DEVELOPMENT CODE [ORDINANCE NO. 20-02] OF THE CITY OF ROCKWALL, AS HERETOFORE AMENDED, FOR THE PURPOSE OF AMENDING PLANNED DEVELOPMENT DISTRICT 46 (PD-46), BEING A 47.37-ACRE TRACT OF LAND SITUATED WITHIN THE J. A. RAMSEY SURVEY, ABSTRACT NO. 186. CITY OF ROCKWALL. ROCKWALL COUNTY, TEXAS AND MORE FULLY DESCRIBED AND DEPICTED HEREIN BY EXHIBIT 'A' OF THIS ORDINANCE; PROVIDING FOR SPECIAL CONDITIONS; PROVIDING FOR A PENALTY OF A FINE NOT TO EXCEED THE SUM OF TWO FOR EACH THOUSAND DOLLARS (\$2,000.00) OFFENSE: PROVIDING FOR A SEVERABILITY CLAUSE; PROVIDING FOR A **REPEALER CLAUSE; PROVIDING FOR AN EFFECTIVE DATE.**

WHEREAS, the City has received a request from Trenton Austin of GT Plumbing Services, LLC on behalf of Tim Connolly of Connolly Squared, LLC for the approval of a Zoning Change to amend Planned Development District 46 (PD-46) [*Ordinance No. 21-32*] for the purpose of allowing *Building Maintenance, Sales, and Service with Outside Storage* as a permitted land use on a 1.00-acre parcel of land identified as Tract 2-8, Abstract No. 186, of the J. A. Ramsey Addition being a portion of a larger 47.37-acre Planned Development District that is situated within the J. A. Ramsey Survey, Abstract No. 186, City of Rockwall, Rockwall County, Texas, identified as Planned Development District 46 (PD-46) [*Ordinance No. 99-05*], which is more fully described and depicted in *Exhibit 'A'* of this ordinance, and hereinafter shall be referred to as the *Subject Property* and incorporated by reference herein; and,

WHEREAS, the Planning and Zoning Commission of the City of Rockwall and the governing body of the City of Rockwall in compliance with the laws of the State of Texas and the ordinances of the City of Rockwall have given the requisite notices by publication and otherwise, and have held public hearings and afforded a full and fair hearing to all property owners generally and to all persons interested in and situated in the affected area, and in the vicinity thereof, and the governing body in the exercise of its legislative discretion, has concluded that Planned Development District 46 (PD-46) [*Ordinance No. 21-32*] and the Unified Development Code [*Ordinance No. 20-02*] should be amended as follows:

NOW, THEREFORE, BE IT ORDAINED BY THE CITY COUNCIL OF THE CITY OF ROCKWALL, TEXAS:

SECTION 1. That the approval of this ordinance shall supersede all requirements stipulated in *Ordinance No 21-32*;

SECTION 2. That the *Subject Property* shall be used only in the manner and for the purposes authorized by this Planned Development District Ordinance and the Unified Development Code [*Ordinance No. 20-02*] of the City of Rockwall as heretofore amended, as amended herein by granting this zoning change, and as maybe amended in the future;

SECTION 3. That development of the *Subject Property* shall generally be in accordance with the *Concept Plan*, described in *Exhibit 'B'* of this ordinance, attached hereto and incorporated herein by reference as *Exhibit 'B'*, which is deemed hereby to be a condition of approval of the amended zoning classification for the *Subject Property*;

SECTION 4. That development of the *Subject Property* shall generally be in accordance with the *PD Development Standards*, described in *Exhibit* 'C' of this ordinance, attached hereto and incorporated herein by reference as *Exhibit* 'C', which is deemed hereby to be a condition of approval of the amended zoning classification for the *Subject Property*;

SECTION 5. That the official zoning map of the City of Rockwall, Texas be corrected to reflect the change in zoning described here in.

SECTION 6. That any person, firm, or corporation violating any of the provisions of this ordinance shall be deemed guilty of a misdemeanor and upon conviction shall be punished by a penalty of fine not to exceed the sum of two thousand dollars (\$2,000.00) for each offense and each and every day such offense shall continue shall be deemed to constitute a separate offense;

SECTION 7. That if any section, paragraph, or provision of this ordinance or the application of that section, paragraph, or provision to any person, firm, corporation or situation is for any reason judged invalid, the adjudication shall not affect any other section, paragraph, or provision of this ordinance or the application of any other section, paragraph or provision to any other person, firm, corporation or situation, nor shall adjudication affect any other section, paragraph, or provision of the Unified Development Code [*Ordinance No. 04-38*], and the City Council declares that it would have adopted the valid portions and applications of the ordinance without the invalid parts and to this end the provisions for this ordinance are declared to be severable;

SECTION 8. The standards in this ordinance shall control in the event of a conflict between this ordinance and any provision of the Unified Development Code [*Ordinance No. 04-38*] of any provision of the *City Code*, ordinance, resolution, rule, regulation, or procedure that provides a specific standard that is different from and inconsistent with this ordinance. References to zoning district regulations or other standards in the Unified Development Code [*Ordinance No. 04-38*] (*including references to the Unified Development Code*], and references to overlay districts, in this ordinance or any of the *Exhibits* hereto are those in effect on the date this ordinance was passed and approved by the City Council of the City of Rockwall, Texas;

SECTION 9. That this ordinance shall take effect immediately from and after its passage;

PASSED AND APPROVED BY THE CITY COUNCIL OF THE CITY OF ROCKWALL, TEXAS, THIS THE 3RD DAY OF MARCH, 2025.

Trace Johannesen, Mayor

ATTEST:

Kristy Teague, City Secretary

APPROVED AS TO FORM:

Frank J. Garza, City Attorney

 1st Reading:
 February 18, 2025

 2nd Reading:
 March 3, 2025

Z2025-003: Planned Development District 46 (PD-46) Page | 2 Ordinance No. 25-XX; PD-46

EXHIBIT 'A':

Legal Description and Survey

BEING 47.37 acres of land situated in the Abstract 186, J.A. Ramsey Survey in the County of Rockwall, Texas and being more particularly described by metes and bounds as follows:

COMMENCING at a point in the south Right of Way of Discovery Blvd, at City Geodetic Control Monument #9. (*NAD83 Texas State Plane GPS Coordinate: 2,607,463.893 E, 7,020,550.132 N feet*) bearing South 73° 10' 43" East, a distance of 2,602.028 feet to the POINT OF BEGINNING;

BEGINNING at a point in the intersection of Springer Rd and Data Dr. (*NAD83 Texas State Plane GPS Coordinate: 2,609,967.107 E, 7,019,844.125N feet);*

THENCE South 00° 12' 17" West following the Eastern boundary line of Planned Development #46, a distance of 951.9 feet for a corner;

THENCE North 81° 8' 11" West, a distance of 1,019.177 feet to the beginning of a curve found in the centerline of State Highway 276, said being the beginning of a curve to the left having a tangent of 730.751 feet and a radius of 6,289.035 feet with a chord distance of 730.268 feet and a chord bearing of North 83 degrees 30 minutes 38 seconds West to a point;

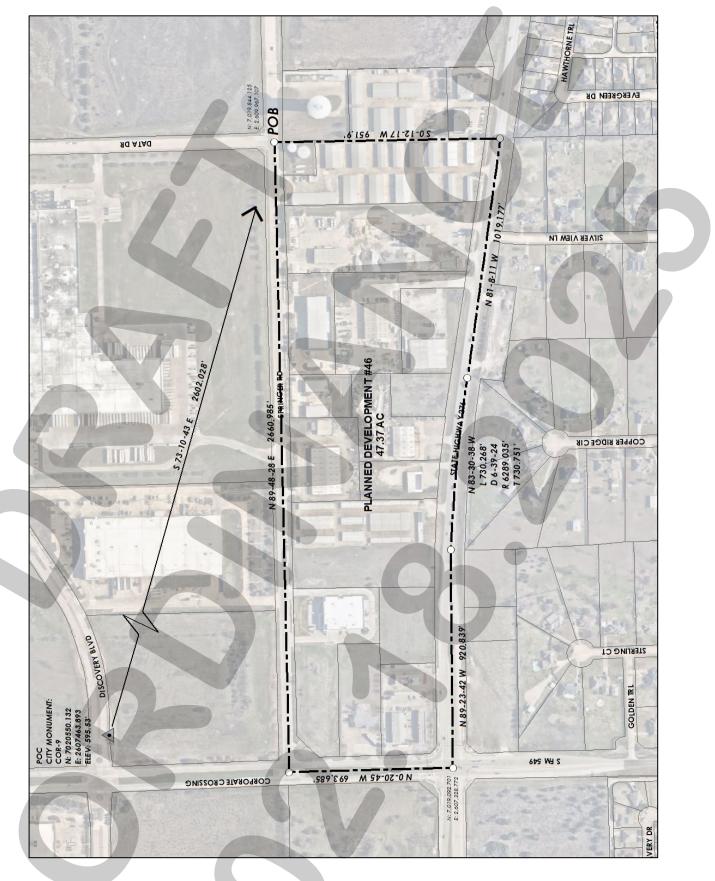
THENCE North 89° 23' 42" West, a distance of 920.839 feet for a corner;

THENCE North 0° 20' 45" West, a distance of 693.685 feet for a corner;

THENCE North 89° 48 28" East, a distance of 2,660.985 feet, to the *POINT OF BEGINNING AND CONTAINING* 47.37 acres of land (2,063,262.886 square feet) more or less.

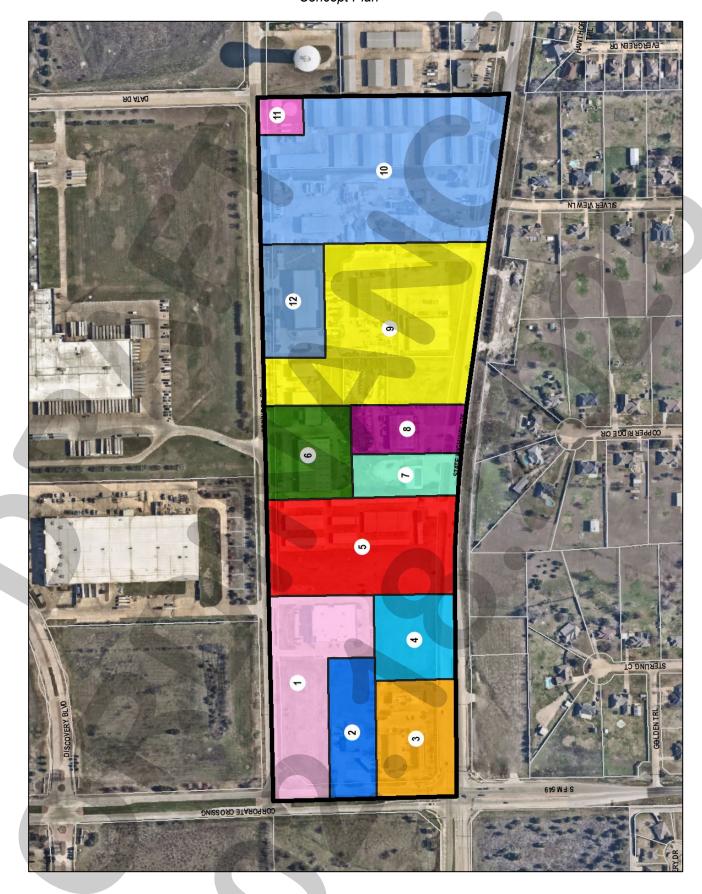
Z2025-003: Planned Development District 46 (PD-46) Page | 3 Ordinance No. 25-XX; PD-46

EXHIBIT 'A': Legal Description and Survey



Z2025-003: Planned Development District 46 (PD-46) Page | 4 Ordinance No. 25-XX; PD-46

EXHIBIT 'B': Concept Plan



Z2025-003: Planned Development District 46 (PD-46) Page | 5 Ordinance No. 25-XX; PD-46

EXHIBIT 'C':

PD Development Standards

- (A) Purpose. The purpose of this amendment to Planned Development District 46 (PD-46) is to supersede Ordinance No. 21-32: however, this ordinance does not change the intent, restrictions, or land uses established in Ordinance No. 21-32 with the exception of adding the Building Maintenance, Service, and Sales with Outside Storage land use to Tract 7 as depicted in Exhibit 'B' of this ordinance.
- (B) Permitted Land Uses. All properties within the boundaries of this Planned Development District as depicted in Exhibit 'B' of this ordinance shall be subject to the permitted land uses stipulated for properties in a Commercial (C) District as specified in Article 04, Permissible Uses, of the Unified Development Code (UDC) [Ordinance No. 20-02] of the City of Rockwall as heretofore amended, as amended herein by granting this zoning change, and as maybe amended in the future; however, the following land uses shall be permitted by-right on the corresponding tract:
 - (1) Tract 3 [Tract 2, Lot 02].
 - Minor Automotive Repair Garage
 - (2) Tract 5 [Tract 2, Lot 06].
 - Mini-Warehouse
 - (3) Tract 6 [Tract 2, Lot 03].
 - ☑ Heavy Construction/Trade Yard
 - (4) Tract 7 [Tract 2, Lot 08].
 - Pawn Shop
 - Building Maintenance, Service, and Sales with Outside Storage¹

NOTES

- The Building Maintenance, Service, and Sales with Outside Storage shall be subject to the following Conditional Land Use Standards:
- (1) All outside storage shall comply with the exhibit in *Figure 1* below.
- (2) Heavy Equipment (i.e. Track Machinery) shall be permitted to be store on gravel; however, the storage of trucks, trailers, Conex boxes, or any other outside storage shall be on a concrete surface. (3) All outside storage shall be situated behind the building and not be visible from SH-276.
- (4) The outside storage areas shall be reviewed for visibility by the Planning and Zoning Commission at the time of site plan. Additional landscape screening may be required by the Planning and Zoning Commission and/or staff at the time of site plan approval.
- (5) All unpermitted improvements shall be removed from the property prior to site plan approval.

FIGURE 1. CONCEPT PLAN FOR 2305 SH-276



RED: OUTSIDE STORAGE AREA; BLUE: STORAGE OF SERVICE TRUCKS; GREEN: FUTURE BUILDING **EXPANSION**

EXHIBIT 'C': PD Development Standards

- (5) Tract 8 [Tract 2, Lot 07].
 - ☑ New or Used Boat Dealership
- (6) Tract 9 [A Portion of Tract 2, Lot 00].
 - ☑ Trucking Company
- (7) Tract 10 [Tract 2, Lot 13].
 - Concrete Batch Plant
 - ☑ Mini-Warehouse
- (8) Tract 12 [A Portion of Tract 2, Lot 00].
 - ☑ Warehouse
- (C) <u>Dimensional Requirements</u>. All properties within the boundaries of this Planned Development District as depicted in *Exhibit 'B'* of this ordinance shall be subject to the dimensional requirements stipulated for properties in a Commercial (C) District as specified in Article 05, *District Development Standards*, of the Unified Development Code (UDC) [Ordinance No. 20-02] of the City of Rockwall as heretofore amended, as amended herein by granting this zoning change, and as maybe amended in the future.
- (D) <u>Legal Non-Conforming Status</u>. All properties within the boundaries of this Planned Development District as depicted in *Exhibit 'B'* of this ordinance shall be allowed to maintain the same exterior building materials that are currently utilized on the existing building for any new buildings that are built; however, if an existing or new building shall be required to an amount that equals 50% of the appraised tax value of that building, the building shall be required to adhere to the requirements of the Commercial (C) District as stipulated in Article 05, *District Development Standards*, of the Unified Development Code (UDC) [Ordinance No. 20-02] of the City of Rockwall as heretofore amended, as amended herein by granting this zoning change, and as maybe amended in the future.

Z2025-003: Planned Development District 46 (PD-46) Page | 7 Ordinance No. 25-XX; PD-46